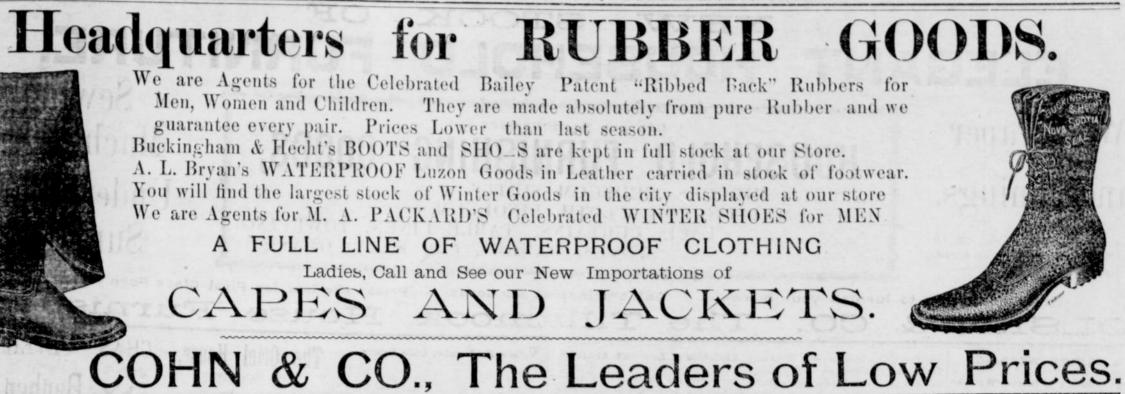
THE TILLAMOOK HEADLIGHT, OCTOBER 17, 1901.



# CHANCE FOR HOMESTEADS.

Part of Grand Ronde Reservation N. R. S W.

Will be Thrown Open Soon. There will be quite a rush for home- int. in E 1/2, Se 1/4, sec. 21, tp. 1 S, R. 9 W. ads on the Grand Ronde Indian resertion next Summer, in the opinion of Sw 1/4, sec. 26, and W 1/2 of Nw 1/4, sec. 34, wis Shortridge, a merchant of Dolph, tp. 4 S, R. 10 W.; same to Thomas G. llamook County, who, with his daugh. | Turner. r, is registered at the Perkins, "That U.S. to Thomas Williams, Sw 14, sec. rtion of the reserve not allotted to the 17, tp. 2 N, R. 7 W. dians is to be purchased from them E. L. McNeil to the Duncan and sverv likely to be thrown open to set- tp. 1 S, R. 7 W. ement in July next," said Mr. Short. M. F. McNeil to The Duncan and mber of tracts that can be trans. 10, tp. 1 S, R. 7 W. ormed into good homes. The big timber A. W. Severance to Delos A. Blodgett, as all destroyed by fire as early as the E1/2 of Sw 1/4 and lots 3 and 4, sec. 30, the distribution of the sector of t ear 1842, and so there will be no induce. tp. 2 N, R. 7 W.

o themselves, so far as the paternal care friend whose exposition of creed and faith of the Government is concerned, and the more nearly tallies with his preconceived Makiny, John D. Edwards, Almeda J Menair and Emity McIntosh, of Tillamook mly agents of Uncle Sam in the reserve ideas. There is not much difficulty in are a school teacher and a doctor. A this age of varying and fluctuating theew very old Indians are helped in the ology in finding anything we may see matter of provisions, medicine and cloth- all that is necessary is to knock and it ng, but the younger ones have to rustle shall be opened unto us.

A good toll road leads into the coun- of a hired clerk or a bookkeeper.

U.S. to Willard R. Goodspeed, W 1/2 of Ne ¼ and W ¼ of Se ¼, sec. 28, tp. 2 Chas. H. Himes to Louis Olsen, 3-10

U.S. to Benjamin W. Holmes, W 1/2 of

the Government at \$1 10 an acre, and Brewer Lumber Co., E 1/2 of E 1/2, sec. 10,

dge yesterday, " and there are quite a Brewer Lumber Co., W 1/2 of E 1/2, see.

not try to get ahead much. They have very good houses as a general thing, but the premises are run down and bespeak a general air of shiftlessness not found in a white community. "A good toll road leads into the com or themselves. Most of them are only When John D. Rockefeller desires to TIMBER LAND, ACT JUNE 3, 1878.-Notice FOR

try from Sheridan, Yamhill County, and This new pastor whom Mr. Rockefeller the extension of a railroad from some has hired for "the highest salary ever the lots to be in a railroad from some has hired for "the highest salary ever the lots to be in a railroad from some has hired for "the highest salary ever the lots to be in a railroad from some has hired for "the highest salary ever the lots to be in a railroad from some has hired for "the highest salary ever the lots to be in a railroad from some has hired for "the highest salary ever the lots to be in a railroad from some has hired for "the highest salary ever the lots to be in a railroad from some has hired for "the highest salary ever the lots to be in a railroad from some has hired for "the highest salary ever the lots to be in a railroad from some has hired for "the highest salary ever the lots to be in a railroad from some has hired for "the highest salary ever the lots to be in a railroad from some has hired for "the highest salary ever the lots to be in a railroad from some has hired for "the highest salary ever the lots to be in a railroad from some has hired for "the highest salary ever the lots to be in a railroad from some has hired for "the highest salary ever the lots to be in a railroad from some has hired for "the highest salary ever the lots to be in a railroad from some has hired for "the highest salary ever the highest salary ever t point on the West Side would bring it paid to a divinity student who is not yet 4 point on the West Side would bring it within a few hours of Portland, where a good market exists for all that we raise. Mithough not a grain-raising county, is the intention of Mr. Rockefeller to market exists for all that we raise. Although not a grain-raising county, money is very plentiful in Tillamook, as the dairymen and lumbermen have done well in the past few years. We buy all our flour from Yamhill County, however, and we haven't a gristmill in all Tilla-Although not a grain-raising county, is the intention of Mr. Rockefeller to properly as he would train a young busi-

FOREST RESERVE 3ELECTION. United States Land Office, Oregon (liy, Oregon, September 26th, 1901. Notice is hereby given that W.M. G. GOSSLIN, whose P. st Office address is Portland. Oregon, has made amplication to select under the Act of June 4th, 1897 (30 Stats, 36), the following des-cribed tract of surveyed land, to wit:

a nue ath, 1897 [30 Stats 16], the following des-cribed tract of streveyed land, to wit:
West half [E 15] of Northwest quarter [Nu 15].
Bast half [E 15] of Northwest quarter [Nu 16].
Sonthwest quarter [Su 32] of Northwest quarter [Nu 15].
Sonthwest quarter [Su 34] of No thwest quarter [Nu 16].
Sonthwest quarter [Su 34].
Section Thirty-four [34]: Sonthwest guar-ter [Su 42] of Northwest quarter [Nu 34].
Section Thirty-four [35]. Township Four [4].
North, Range Ten [40] West, Willamette Meridian. east quarter of Southeast quarter [Se ]4

3] North, Range ten [10] West, Willan Within the next thirty days from date hereof all protects or contexts against the selection, on the ground that the land described, or any por-tion thereof, is more valuable for its Mineral than for Agricultural purposes, will be received and noted for report o the Commissioner of the General Land Office at Washington, D.C. CHARLES B. MOORES, Kegister.

Dregou. Any and all persons claiming adver-ely the bove described ands are requested to file their 1 ims in this office on or befo e said 29th day of

mber, 1901. CHAS. B. MOORES, Register

ALMED of Tillamoo Of Tillamo & county of Tillamoo Oregon, has this day filed in the sworn statement No. 3506 for the the lots 6 and 7 and 8 be of Nw 14 of the lots 6 and 7 and 8 be of Nw 14 of

FOREST RESERVE SELECTION. United States Land Office, Oregon City, Oregon, September 20th, 1901. Notice is hereby riven that WM. G. GOSSLIN, whose Post Office address is Portland, Oregon, has made souther to select under the Act of

whose Post Office address is Portland, Oregon, has made application to select under the Act of June ath. 1897 (3) Stats. 36), the following des-cribed tract of surveyed Land, to wit: North half, N 35 of South half, 8 35, Section Thirty-five 35, Township Four 4 North, Range Ten, 10, West, willamette Meridian. Wi him the next thirty days from date hereof, all protests or contests against the selection on the ground that the land described, we any por-tion thereof, is more valuable for its Minerat than for Agricultural purposes, will be received and noted for report to the Commissioner of the General Land Office at Washington, D.C. CITAS, B. Moones, Register.

FOREST RESERVE SELECTION. FOREST RESERVE SELECTION. United States Land Office, Oregon City, Oregon, September zoh, tool. Notice is hereby given that A. P. HAM-dOND, whose Post Office address is Portland, regor, has made application to select under he Act of June 4th, 187 '30 Stats, 36', the fol-owing described rate of surveyed land, towit Southwest quarter. Sw §2, of Notheast quar-Sector Thirty Three, 33, lowiship Southwest quarter. Sw ¼, of Northeast quarter Ne ¼, Section Thirty Three, 33, Township Four, 4, North, Range Nine, 9, West, Willametty Meridian.

Lot One, I. Section One, r. Township Three, North, Range Ten, 10, West, Willamette Me-

3 North, Range ten, Within the next thirty days from date hereof, all protests or contests against the selection on the ground that the land describe I, or any por-tion thereof, is more valuable for its Mineral than for Agricultural purposes, will be received and noted for report to the Commissioner of the General Land Office at Washington, D.C. CHAS, B. MOORES, Register.

CHAS. B. MODRES, Register. FOREST RESERVE SELECTION. United States Land Office, Oregon City, Oregon, -cptember seih, 1007, Notice is hereby given that A. B. HAM. MON1, whose Post Odice address is Portland, Oregon, has made app ication to select under the Act of June 4th, 1897 (30 Stats 36, the fol-lowing described tract of surveyed hand, to-wit to Northwest quarter (Nw 34) of Northeast quarter (Ne 34). Northeast quarter (Se 35, South Hall (S 55) of Southwest quarter (Se 46, Southwest quarter (Se 47), South Mail (S 55) of Southwest quarter (Se 48, Southwest quarter (Nw 44), Section Fight (Se 55), South Mail (S 55) of Southwest quarter (Se 47), Southwest quarter (Se 47). Section Thirty Three (10). Township four (41) Section Thirty Three (10). Township four (41) Section the karge Nine (9) West, Wilamette Meridian. Within the uext thirty days from date hereof, all protests or contexts analist the selection on the servend that the land described or any

all protests or contests arguins the selection on the ground that the land described, or any portion thereot, is more valuable for its Mineral than for Agricultural purposes, will be received and noted for report to the Commissioner of the General Land Office at Washington, D.C. CHAS. B. MOONES, Register.

FOREST RESERVE SELECTION. United States Land Office, Oregon City, Orejon, September 26th, 1991. Notice is hereby given that W. G. HOWELL, whose Po t Office addr ss is Astoria, Oregon, has made application to select under the Act of une 4th, 1897 [jo Stats 'b], the following des-ribed tract of surveyed layd. Lowit :

FOREST RESERVE SELECTION. United States Land Office, Oregon City, Oregon, September 26th, root. Notice is hereby give that WM G. GOSSILN, whose Post Office address is Portland, Oregon, has made application to select under the Act of June 4th 4897 (30 Stats, 30), the following des-cribed trate of surveyed land, to wit is Southeast Omniter Ge k/10 d' Northeast Our

FOREST RESERVE SRLECTION. United States Land Office, Oregon City, Oregon, September 20th, loot. Notice is hereby given that WM. 6. GOSSL'N, whose Post Office address is Portland, Oregon, has made application to select under the Act of June 4th, 4807 (30 Stats, 35), the following des-cribed tract of surveyed land, lowvit: West Half of East Half (W % of E %), South Half of Northwest Quarter (8 ½ of N w ½), Southwest Quarter (8 ½), Section Nine (0); Northeast Quarter of Northwest Quarter (No % of N w ½), Section Fifteen (15), Township Tiree (2) North, Range Ten (10) West, Willamette Meridian.

(4) North, Hange ten days from date hereof, Meridian. Within the next thirty days from date hereof, all protests or contests against the selection on the ground that the land described, or any por-tion thereof, is more valuable for its Miaeralis than for Agricultural purposes, will be received and uoted for report to the Commissioner of the General Land Office at Washington, D.C. Citas. B. Mooass, k gister.

FOREST RESERVE SELECTION. United States Land Offlee, Oregon City, Oregon, September acth, 1901 Notice is hereby given that WM. G. GOSSI, I.N., whose Post Office address is Portland. Oregon, has made application to select under the Act of June 4th, 1897 (as Stats 'go, the following des-cribed tract of surveyed land, to wit: Wether One user (Ne K. West, Half (W %).

Within the next thirty days from date hereol

all protests or contests against the selection on the ground that the land descr hed, or any por-lion thereof, is more valuable for its Minerals than for Agricultural purposes, will be received and noted for report to the Commissioner of the General Land Office at Washington, D.C. CHAS. B. MOORES, Register.

Oregon City, Oregon, September 26th, forf. Notice is hereby given that W. G. HOWELL, whose Post Office and ress is Portland, Oregon, has made application to select under the Act of June ath, 1897 (30 Stats 46), the following des-eribed tract of surveyed land, to-wit: South half, 8 %. I North half, N %, Section Tirree, 3, Township Three, 4, North, Kange Ten, 10, West Willamette Meridian Within the next thirty days from date hereof, all protests or contests against the selection, on the ground that the land described, or any por-tion thereof, is more valuable for its Minerat than for Agricultural purposes, will be received and noted for report to the Commissioner of the temeral Land Office at Washington, D.C. CHAS, B, MOOKES, Register.

TIMBER LAND, ACT JUNE 3, 1878 .- NOT

 aribed tract of surveyed land, to-wit:
 Southeast Quarter (Se ½) of Northeast Quarter (Ne ½). Southeast Quarter, Se ½, Section
 ter (Ne ½). Southeast Quarter, Se ½, Section on the same of the surveyed land, to-wit (Se ½). Township Four (4) North,
 Within the next thirty days from date hereof, all protests or contests against the selection on the groand that the land des ribed, or any por this for a data for the surveyed for report to the Commissioner of the General Land Office at Washington, D.C.
 CHAS B. MOORES, Register. Range No. 6 West, and will offer proof to show that the land sought is more valuable for its timber or stone than for agricultural purposes, and to establish her claim to said land before the Reg ster and Receiver of this office at Oregon City, Ore., on Wednesday, the 20th day of November, ifoi. She names as witnesses: Coleman H. Wheeler, Maude A. Bryani and Laura E. Nichols, of Nehalem, Oregon; Charles Ream, of Por land. Any and all persons claiming adversely the above-described lands are requested to file their claims in this office on or before said 20th day of November, 1901.

Of November, 1901. CHAS. B. MOORES, Register

CONTEST NOTICE. Department of the Interior, United States Land Office Oregon (ity, Oregon September sth., ficient contest afficient having

A Build office by WILLARD N. JO filed in this office by WILLARD N. JO testant, against Homestead cutry M made December 7, 1892, for W ½ of Se inade becember 7, 1892, for W % of Se 14, Se 15 of Se 14 and Sw 14 of Ne 14, section 24, rowinshi 3 N, range 5 W, by JAMISS M, HURSH, cou-testee, in which it is alleged the contestan knows the present condition of the same ; alse that said entryman has whely abandoned hi said claim since making entry thereof, and tha he has never cultivated it or improved it or re-sided upon in at all, nor has any one acting fo-him, and that said alleged absence from the sati land was of due to his employment in the Army, Navy or Marine Corps of the Unite Sutes as a private solder, officer, seaman 0 marine during the war with Spain, or durin any other war in which the United States ma be engaged, said parties are hereby unithed t maining during the which the United States he engaged, said parties are hereby notif-appear, respond and offic evidence tour said allegation at 10 o'clock a.m., on Oc right, yoo, before the Register and Receiv-the United States Land Office, in Oregon

Oregon. The sold contestant having, in a proper-davit, field Angast 31, 1901 set forth facts whish show that after due diligence personal ser-of this notice can not be made, it is her-ordered and directed th t such notice be gliby due and proper publication. CHAULES B. MOORES, Register.

TIMBER LAND, ACT JUNE 3, 1878.-NOTICE FOR PUBLICATION United States Land Office,

all the Public Land States by wing des August 4, 1892, MAUDE A, BRYANT,

North, Range Oregon, has this day filed in this offic

critect tract of surveyed land, to wit : N. rthienst Quotier (Ne §4), West Half (W §6). North Half (N §4) of Southeast Quarter (Se §4), Section Twenty-six (26); North Half (N §4) of Northwest Quarter (Nw §4), Soction Thirty-five (35). Township Four (4) North, Range ten (16) West Williamete Meridian.

FOREST RESERVE SELECTION. United States Land Office, Oregon City, Oregon, Sentember 26, 1

14 of Se 14, of Se 14 and Ne 14 of Sw 14. in Tillamook City as soon as checked da sec. 2, tp. 1 N. R. 7 W.


Crouen, S 1/2 of lot 2, sec. 13, tp. 3 N. R. before freight leaves the wharf.

٢. I Londen

# School Books.

U.S. to Godfred Marolf, S 1/2, Ne 1/4, Nw the Company's office on Lamb's wharf

and ready for delivery. Robert and Cora Krebs to J. Frances All local and back charges must be paid



Godfred Marolf to Delos A. Blodgett, S<sup>1</sup>/<sub>2</sub> of Ne<sup>1</sup>/<sub>4</sub> and Nw <sup>1</sup>/<sub>4</sub> of Se<sup>1</sup>/<sub>4</sub> and Ne<sup>1</sup>/<sub>4</sub> of Sw <sup>1</sup>/<sub>4</sub> sec. 2, tp. 1 N. R. 7 W. U.S. to Edgar W. Esknidge, Nw <sup>1</sup>/<sub>4</sub>, sec. 26, tp. 2 S, R. 8 W. U.S. to Richard Allen, Ne<sup>1</sup>/<sub>4</sub> of Sw <sup>1</sup>/<sub>4</sub>, w<sup>1</sup>/<sub>4</sub> of Se<sup>1</sup>/<sub>4</sub> and W<sup>1</sup>/<sub>2</sub> of Ne<sup>1</sup>/<sub>4</sub>, sec. 20, p. 4 S, R. 10 W. Definition of the line of U.S. to Richard Allen, Ne ¼ of Sw ¼.
 Nw ¼ of Se ¼ and W ½ of Ne ¼, sec. 20.
 tp. 4 S, R. 10 W.
 and the metals with the following with sec. 20.
 tp. 4 S, R. 10 W.
 and the metals with the with the following with sec. 31, Tp. 4 S, R. 10 W.
 and the metals with the following with sec. 31, Tp. 4 S, R. 10 W.
 base of the metals with the with the following with sec. 31, Tp. 4 S, R. 10 W.
 base of the metals with the with the

Real Estate Transfers.<br/>George Irwin to H. F. Goodspeed,<br/>varions tracts.ness man to manage one of the depart-<br/>ments of his oil traffic.CONTEST NOTE:<br/>Department of the Interior,<br/>Gospel excepts was much in vogue in<br/>the Middle Ages, when every robber har-<br/>on had his special chaplain to preach in<br/>theology suitable to the peculiar condi-<br/>theology suitable to the deepest dungcon beneath<br/>the asset of the asset as and offer enther as and offer enther as and offer enther and desire there as all since isad-<br/>or has he cultivatal or improved the same at<br/>and se 14 of Sw 14 of CRAS. B. MOORES, Register. FOILEST RESERVE SELECTION. Ended states Land. Office; Oregon City, Oregon; By Dember 36th, 1901. Notice is hereby given that W. G. HOWRLL, whose Post Office address is Astoria. Oregon, has male application to select under the Act of June ath, 1997 jo Stats. 46), the following des-crithed tractof sinveyed hand to wit : North half. N. 19, of North half. N. 56, Section Ten, in Josenship Three. 1 North, Hange Ten, in: West, Williamette Meridian. Within the next thirty days from date hereof, all protests or contests agained the selection, on the ground that the land described, or any por-tion thereof, is moor valuable for its Mineral than for Agricultural purp ses, will be received and noted for report to the Commissioner of the General Land Office et Washington, D.C. CHAS. B. MOORES, Register.

Oregon The said contestant having, in a proper affi-davit, filed september 20th, 1501, set forth facts which show that after due diligence personal service of this notice cannot be made, it is hereby ordered and direct-d that such notice be given by doc and p oper publication. CHARLES IL MOORES, Register.

CHAS. B. MOORES, Register. FOREST RESERVE SYLECTION. United States Land Office, Orgon City, Oregon. September 26th, 1971. Notice is hereby given that WM. G. GOSSLI, N. whose host office address is Portland. Oregon, has made application to select under the Act of June 4th, 1897 (20 Stats, 56), the following des-eribed tract of surveyed land, to wit: Southwest quarter (5% % of Southeast quar-ter 'Se § ). Section 25 : Northwest quarter [N w willamette Meridian. South half of Northwest quarter [5 % of N w Willamette Meridian. South half of Northwest quarter [5 % of N w Willamette Meridian. South half of Northwest quarter [5 % of N w Willamette Meridian. Within the next thirty days found ate hereof, its in for apriceultural purposes, will be received and noted for report to the Commissioner of the General Land Office at Washington, D.C. CIAS. B. MOORES, Register. FOREST RESERVE SELECTION. United States Land Office. Oregon City, Oregon, September 26th, 1997. Notice is hereby given that WM G. GOSSLIN. whose Post Office address is Portland, Oregon, has mad - application to select under the Act of june 4th, 1899 (3) Stats, 36), the following des-cribed tract. fsurveyed iond, to wil: Lots One (1), Two (2), South Half of North-east Quarter (8) of Ne (3), Section Four (4); Southeast Quarter (8) of Ne (3), Section Four (4); Southeast Quarter (8) of Ne (3), Section Four (4); Southeast Quarter (8) of Ne (3), Section Fight (8). Township Three (3) North, Range Ten (10) West, Willauncite we data: Within the uset thirty days from date hereof, all protests or contests against the selection on

tion thereof, is no evaluable for its Miners than for Agricultural purpose, will be receive and noted for report to the Constissioner of th General Land Office at Washington, D.C. Chastles B. Mooras, Register.

oner of the

CHARTER B. MORRE, REPRET. FORREST RESERVE SELECTION. Dregon City, Oregon. September 26th, 1907. N theo is hereby given that A B HAM-MAND, whose lost Office address is Portland, oregon, has made application to select under the Art of June 4th, 1967 [30 Stats, 96]. the fol-lowing described tract of surveyed limit to writ: Northeast quarter, Ne ¥, of Southeast quarter, Ne ¼, of Northeast quarter, Ne ¥, Section Thirty, 96, Township three, 1, North, Range Nice, 9, West, Willemette Meridian. Within the next thirty days from date hereof, and protests or contests against the selection on the ground I at the land described, or any por-tion thereof. Is more valuable for its Mineral and noted for regort to the Commissioner of the General Land Office at Washington, LC. CHAR. B MORRES, Register,

CHAR B. MOORES, Register.

FOREST RESERVE SELECTION.
United States Land Office,
Oregon City, Oregon,
September 26, 1997.
Notice is hereby given that A, B. MAM
MOND, whose Post Office address is Astoria, Oregon,
has made application to select under the Act of
June 4th, 1997 [20] Stats, 26]. The following described inst to select under the following described inst following described inst to select under the following descri

ght is more valuable for its timbe land sought is more valuable for its timber or stone than for as jenth all parposes, and to establish her claim o said land before the Regis-ter and Receiver of this office at Oregon (ity, Oregon, on Wednesday, the 20th day of No-vember, 1901. She names as w thesees : Mamie A. Akin, Co emain H. Wheeler, Laura E. Nichols and John C. Bryant, of Nehalem, Oregon

E. Automatic and all persons claiming advectely the Auty and all persons claiming advectely the above-described lands are requested to file their et.i s in this office on or before said with day of November, 1991. CHAS B. MOORES, Register.

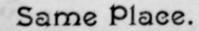
FOREST RESERVE SELECTION. United states Land Office, O egon City, Oregon, September 36th, 1901, Notice is hereby given that WM. G GOSSLIN, whose Post Office address is Portland, Oregon, has made application to select under the Act of June 4th, 1897 (30 Stats 30), the following des cribed tract of surveyed land to-wit: Northerest anarter (X= 51.04 Southerst quarter

The dract of surveyed hand to wit: Northeast quarter [Se 4,] of Southeast quarter [Se 5]. Section Eight [8]. West half [W  $\frac{1}{2}$  of Northwest quarter [Nw  $\frac{1}{2}$ ], of Southeast quarter [No  $\frac{1}{2}$ ]. Section Nine eq. [9]. Township Four [4]. North, Range Nine [9] West Lots One [4]. Two [2]. Section Nine eq. [9]. Township Four [4] North, Range Nine [6] West Lots Two [2]. Section Twelve [1]. Lots One [1] Satzen [16]. Section Twelve [1]. Lots One [1] teen [1]. East Half [E 5] of southeast quarter [se  $\frac{1}{2}$ ]. Section Twenty Three [23]. Lots Twelve [13] section Twenty Three [23]. Lots Twelve [13] and Thirteen [6]. Section Twenty Twelve [13] and Thirteen [6]. Section Twenty Setter [14] and Thirteen [6]. Section Twenty Twelve [13] and Thirteen [6]. Section Twenty Twelve [13] and Thirteen [6]. Section Twenty Twelve [12] and Thirteeo [12]. Lois Twelve [12] and Thirteeo [12]. Section Twenty [10] West Willamette Merician. North Haf, of Northenst quarter [N <sup>3</sup>/<sub>2</sub>, of Ne <sup>4</sup>/<sub>2</sub>]. South-west Quarter of Northeast Quarter [5w <sup>1</sup>/<sub>2</sub>, of Ne [4]. Northeast Quarter of Southwest Quarter Ne <sup>1</sup>/<sub>2</sub> of Ne <sup>4</sup>/<sub>2</sub>]. South-west Quarter of Northeast Quarter [5w <sup>1</sup>/<sub>2</sub>, of Ne [4]. Northeast Quarter of Southwest Quarter Ne <sup>1</sup>/<sub>2</sub> of Sw <sup>4</sup>/<sub>3</sub>]. Section S-v-inteen [17]. Town-ship Three [3] North, Range Ten [10] West, williamette Meridian. Within the next thirty days from data hereof, ul protests or contests against the selection on

all protests or contests against the selection or the ground that the hand d serided, or any por-tion thereof, is more valuable for its Minera than for A cicultural purposes, will be receive and noted for report to 1 e Commissioner of the General Land Office at Washington, D.C. Cuas. B. Mooses, Register.

School Books.

LAMB'S, State Depository.



All Books Exchanged.