いた 常教 、

MEDEORD MAIL TRIBUNE MEDEORD OREGON WEDNESDAY, FEBRUARY 8, 1911.

CITY NOTICES.	CITY NOTICES.	CITY NOTICES.	CITY NOTICES.	CITY NOTICES.	CITY NOTICES.	City Property
		50 feet; rate per foot \$1.05; amount	be given to the owners, or reputed	of Medford, Ore. Frontage 84 feet	Mail-Tribune, a newspaper published	Ully I Toport
An and manage destantage the susant	accurate recorder's records of Inclusor	\$52.50	lowners, of said property, and that	land domesthed in Vol 53 nugo 10.	and of general circulation in said city, in the manner provided by ordi-	
ent on the property benefited for	county, Oregon; 50 feet; rate per	Assessment No. 34-C. W. Palm.		Louiste secondar's seconds of lockson	nance No. 250 of said City.	FIRST CLASS DUSINEED FOR
e cost of laying a 6-inch water ain on South Ivy street from Ninth	1 1 1 1 1 1 1 1 1 1 1 1 1 1 1 1 1 1 1	A stand it of the drand finement front	THE OF SHID CITY, FOR THE CONSCLUM OF	county, Oregon. 84 feet; rate per	The foregoing ordinance was passed by the City Council of the	
reet to south city limits, and direct-	Palm. Lot 6, block 73	, age 50 feet on the east side of South	streets therein	oot, 88c; amount, \$73.02. Assessment No. 9-Effle Burch.	City of Medford, Oregon, on the 17th	tiên ce.
g the recorder to enter a statement	original townsite of the city of Med-	Ivy street, and described in Vol. 73, page 375, county recorder's records of Jackson county. Oregon: 50 feet:	Section 3. It is further ordered	North 30 feet of lot 12; block 1.	day of January, 1911, by the follow-	L'weinings of an analysis
ereof in the water main lien dock-	ford, Oregon; frontage 50 feet on the	of Techner county Orogon' 50 fept:	that the notice above provided for	ottage Home addition to the City	Merrick, aye; Watt, aye; Wort-	of the city at prices rauging no
The city of Medford doth ordain	described in Vol. 69, page 601	rate per foot \$1.05; amount \$52.50.	be published three times in the Daily	if Medford, Ore. Frontage 30 feet	man, aye; Emerick, absent; Eifert,	19000 00 910,0000.
Section 1. Whereas, the city coun-	county recorder's records of Jackson	Assessment No. 35-C. W. Palm.	lished and of general circulation in	and described in Vol. 63, page 10.	aye, and miller, aye.	A good platting proposition
did heretofore, by resolution de-	county, Oregon: 50 feet; rate per	Lot 12, block 11, original cownaice	said city in the manner provided	ounty recorder's records of Jackson	Approved January 18, 1911. W. H. CANON, Mayor.	en acres within city limits, on go
are its intention to lay a flinch	AND AN AN ANT THE TRACT AND	lame to foot on the onst allo of South	by ordinance No. 250 of sald city.	county, Oregon. 30 feet; rate per foot, 88c; amount, \$26.40.	Attest:	street, \$6000.
	Lot 5, block 73, original townsite	ivy street, and described in vor. 13,	passed by the dity Council of the	Assessment No. 10-E. J. Fouts.	ROBT. W. TELFER,	Best residence lots on West Ma
its, and to assess the cost thereaf				A parcel of land fronting 100 feet, on the east side of Cottage street,	City Recorder.	street; south fronts; 70x140; cor
the property fronting on said por-	face atread and departited in Val 64	Thip nor mot al.vo. amount bos.av.	and or ourself, so and of one	and described in Vol. 76, page 476.	NOTICE.	or inside lots, \$1575.
frontage of said property and	page 601, county recorder's records	Assessment No. 35-The Society	Welch absent, Merrick ave, Emer-	county recorder's records of Jackson	To the owner, or reputed owner,	Lots on paved screet, with all
a time and place for hearing pro-	rate ner foot \$1.05; amount \$52.50.	Jesus and Mary, Lot 7, block 72,	lck aye, Wortman aye, Eifert aye, and	county, Oregon. 100 feet; rate per foot, 88c; amount, \$88.	of each parcel of property described in the foregoing ordinance, as named	Lots on Second street, with wa
against the mying of same	Assossment No. 15-A. J. Wilks	original townsite of the city of Med-	artistics by at	Assessment No. 11-Cora Lyon.	therein, and in the lien declared by	and sewer, \$350.
ter main on said part of said street	Lot 4, block 73, original townsite of	ford, Oregon; frontage 50 feet on the east side of South Ivy street, and	W. H. CANON,	A parcel of land on the southwest	said ordinance, as recorded in the	
ns aferesald.	age 50 fest on the west side of South	described in Vol page, county	Attest: " Mayor.	intersection of East Main street and	You are hereby notified that the	property and you will find we had
And whereas, said resolution was	tyy street and described in Vol. 73.	recorder's records of Jackson county.	ROBT. W. TELFER, City Recorder.	the west side of Cottage street, and	assessment declared by the foregoing	lit at prices and terms that are alw
y published and posted as requir-	page 308, county recorder's records of Jackson county, Oregon; 50 feet;	Oregon: 50 feet; rate per foot \$1.05; amount \$52.50	City Recorder.	described in Vol. 58, pages 259, 470	ordinance has been made and the lien	a table
d offy:	rate ner font \$1.65; amount \$52.50.	Assessment No. 37-The Society	NOTICE.	and 471, county recorder's records of	docket, and that the same is due and you are hereby required to pay the	W. T. YORK & CO.
and whereas a meeting of the	Assertant No. 16-Wesley W.	of the Sisters of the Holy Names of	To the owner, or reputed owner, of	rate per foot, 88c; amount, \$32.56.	same to the city recorder within ten	102 West Main.
nell was held at the time and	Truax. Lot 3, block 73, original	Jesus and Mary. Lot 8, block 72, original townsite of the city of Med-	the foregoing ordinance, as named	Assessment No. 12-Carrie E.	days from the service of this notice,	Bell phone 3301. Home phone
the nurnose of considering any	gon: frontage 50 feet on the west	ford. Oregon; frontage 50 feet on	therein, and in the lien declared by	Leonard. A parcel of land fronting	which service is here made by the publication of the foregoing ordi-	
h protests but no protests were	side of South Ivy street, and describ-	the east side of South Ivy street, and	said ordinance, as recorded in the	street, and described in Vol. 82, page	nance and this notice three times in	
said time, or at any other time	ed in Vol. 63, page 30, county re-	described in Vol page county recorder's records of Jackson county.	You are hereby notified that the	203, county recorder's records of	The Medford Mail-Tribune, pursuant	
said laying of said water main	Oregon; 50 feet; rate per foot \$1.05;	Oregon; 50 feet; rate per foot \$1.05;	assessment declared by the foregoing		to an order of the City Council of said city.	CHE VAL
the assessment of the cost thereof	amount \$59.50	amount \$52.59.	ordinance has been made and the	Assessment No. 13-Maria L.	ROBT. W. TELFER,	I UI DUI
aforesaid, and said council hav	Assessment No. 17-Adrian G.	Assessment No. 38-The Society of the Sisters of the Holy Names of	docket, and that the same is due		City Recorder.	
that said water main was and is	cownsite of the city of Medford Ore-	Jesus and Mary, Lot 9, block 72.	and you are hereby required to pay	feet on the west side of Cottage street, and being a portion of that	Carlo Vine and Carlo Carlos Contractor	15 acres, 3 miles from Tale
material benefit to said city and	cont frontage 50 feet on the west	original townsite of the city of Med-	the same to the City Recorder with-	parcel of land described in Vol. 42.		fenced, timber, alfalfa and fruit lan good house, pure water, 3/ mile fro
at all property to be assessed there a	side of South Ivy street, and des-	ford, Oregon; frontage 50 feet on the east side of South Ivy street, and	notice which service is made by pub-	page 621, county recorder's records		school, 300 young pear trees, love
extent of the probable amount of a	meandar's records of Inckson county.	described in Vol page county	lication of the foregoing ordinance	of Jackson county, Oregon. 58 feet; rate per foot, 88c; amount, \$51.04.	Now	nlace: \$2000, one-half down.
respective assessments to be lev .	Gregon: 50 feet: rate per foot \$1.05:	recorder's records of Jackson county,	and this notice three times in the	Assessment No. 14-Victoria M.	the state of all parts and a set of the	This 15 acres is one of the lo liest small ranches in southern O
against said property, did order	Assegament No. 18-W. H. Rar-	Oregon; 50 feet; rate per foot \$1.05; amount \$52.50.	an order of the City Council of said	Chessmore. A parcel of land front-	and the second sec	gon Sheltered by the hills fr
and whereas the cost of said wa-	don et al Lot 1 block 73, original	Assessment No. 39-The Society	city. ROBT. W. TELFER,	ing 50 feet on the west side of Cot- tage street, and described in Vol. 66,	At Home	the cold winds of winter, deep, f
main has been and hereby is de-	townsite of the city of Medford, Ore-	of the Sisters of the Holy Names of losus and Mary Lot 10 block 72	City Recorder.	page 487, county recorder's records	A AU A AUTAIU	tile soil, an ideal place for health.
ow therefore it is hereby fur-	ide of South Ivy street, and des-	Jesus and Mary. Lot 10, block 72, original townsite of the city of Med-	ORDINANCE NO. 447.	of Jackson county, Oregon. 50 feet;		\$134 Acre. Also 34 acres, 1 mile from Tale
determined that the proportion la	cribed in Vol. 80, page 162, county	ford. Oregon; frontage 50 feet on	An ordinance assessing the prop-	rate per foot, 88c; amount, \$44. Assessment No. 15-Victiria M.	In Our	12 acres of fruit, family orchard
share of the cost of laving saidly	recorder's records of Jackson county.	the east side of South Ivy street, and	erty adjacent to and benefited by	Chessmore. The south 50 feet of the		bearing; apples, Newtowns, 12 acr
fronting on said portion of said a	amount \$52.50.	described in Vol, page, county recorder's records of Jackson county.	the S-inch lateral sewer constructed	west haif of lot 4, block 2, Cottage	A 1 1 1 1 1 1 1 1 1 1 1 1 1 1 1 1 1 1 1	peach filled; 7 acres timber, irrigat
of is the amount set opposite the	Assessment No. 19 Bernice Cam-	oregon, ao reer, rate per root writer,	along Cottage street from East Main street to south end of said street, for	ford Ore Frontage 50 feet on the	New	dwelling house shaded by large lau trees, plenty of water; fertile so
	aron. North 50 feet of the parcel of		the cost of constructing the same and	west side of Cottage street, and de-		garden spot; pumping plant; tert
and hopefilled by the laying offe	ity of Medford Oregon: frontage bu	of the sisters of the nory mannes of			and the second	\$13,000, \$7000 cash, the balance payments of \$1000 yearly at 6
water main to the full extent of if	leet on the west side of South IVV	JUSUS and Mary, LOU II, DIOCK 16,		recorder's records of Jackson county, Oregon. 50 feet; rate per foot, 88c;	C.	cent.
amount on set annelte the des	troot and described in R-91: 50	original townsite of the city of Med- ford, Oregon; frontage 50 feet on	as follows:	amount. \$44.	Store	\$383 Acre.
active encounte concept the neo 13	159 50	the east side of South Ivy street, and	Section 1, whereas, the council	Assessment No. 16-Conrad Rein-	JULIC	Also 20 acres alfalfa and fr
tonal honofite of said water main	Assossment No. 20. Bernice Cam-	described in Vol page county	did heretofore provide by ordinance	kins. East half of lot 5, block 2, Cottage Home addition to the City of	and a state of the second second second	land, with timber, 1 mile from T ent; \$6500 cash down; just th
id respective parcels of land, and	eron. South 50 feet of the parcel of	recorder's records of Jackson county, Oregon: 50 feet; rate per foot \$1.05;		Medford, Ore. Frontage 79 feet on	When you are down town to-	what a snap, a little over \$300
a paid atroot and the councils	ury of Medford Oregon' frontage 50	AMOUNT SOLOU.	by the construction of the success		morrow or any time this week be	acre. Where can you find near
handly destage each of the par !!	ant on the west side of South Ivy	Assessment No. 41-The Society		described in Vol. 63, page 550, county recorder's records of Jackson county.	sure and call at the new store on	depot and railroad a cheaper pla \$325 Acre.
of property described below te	treet, and described in R-91; 50	of the Sisters of the Holy Names of Jesus and Mary. Lot 12, block 72.	TRUED IF ANY, WAY SAID DRODUCLY	Oregon. 79 feet; rate per foot, 88c;	South Central avenue. You will	Town lots in the newly incorpor
	859 50	original townsite of the city of Med-	should not be assessed for the con-	allodat, goolog.	be surprised at the appearance of	ed town of Talent, Or., on the
by is assessed the amount set a			struction of said sewer, and did fix	Assessment No. 17-M. S. John- ton. East half of lot 6, block 2,	this new location and pleased with	stallment plan.
by is assessed the amount set	Asymptement No. 21-Elizhhoth M	ford, Oregon; frontage 50 feet on	a time for begains any such protecte			From \$150 to \$500 a Lor
by is assessed the amount set is sale each description for the cost lying said water main.	Assessment No. 21-Elizabeth M. Smith, North 50 feet of the parcel	the east side of South Ivy street, and described in Vol page county	a time for hearing any such protests, which notice was given in accordance	Cottage Home addition to the City of		From \$150 to \$500 a Lot. Also 17 acres, 14 acres comm
by is assessed the amount set in site each description for the cort aying said water main. ESSMENT FOR A SIX-INCLUSATION MALE ON SOUTH INT	Assessment No. 21-Elizabeth M. Smith. North 50 feet of the parcel of land marked DO on the map of the city of Medford Oregon: front-	the east side of South Ivy street, and described in Vol page, county recorder's records of Jackson county.	a time for hearing any such protests, which notice was given in accordance with said ordinance more than ten	Cottage Home addition to the City of Medford, Ore. Frontage 79 feet on	the way the goods are displayed.	Also 17 acres, 14 acres comm cial fruit bearing orchard, 2 m
by is assessed the amount set is is to each description for the cort aring said water main. ESSMENT FOR A SIX-INCI (ATER MAIN ON SOUTH IVY) TREET FROM NINTH STREET	Assessment No. 21-Elizabeth M. Smith. North 50 feet of the parcel of land marked DO on the map of the city of Medford, Oregon: front- age 50 feet on the west side of South	the east side of South Ivy street, and described in Vol, page, county recorder's records of Jackson county. Oregon: 50 feet; rate per foot \$1.05;	a time for hearing any such protests, which notice was given in accordance with said ordinance more than ten days before the heginning of the con-	Cottage Home addition to the City of Medford, Ore. Frontage 79 feet on the west side of Cottage street, and	the way the goods are displayed. You will imagine that you are in	Also 17 acres, 14 acres comm cial fruit bearing orchard, 2 m from Talent; \$10,000, one-half
by is assessed the amount set is oslic each description for the cost aying said water main. ESSMENT FOR A SIX-INCI- VATER MAIN ON SOUTH IVY TREET FROM NINTH STREET	Assessment No. 21—Elizabeth M. Smith. North 50 feet of the parcel of land marked DO on the map of he city of Medford, Oregon: front- age 50 feet on the west side of South ivy street, and described in R-101;	the east side of South Ivy street, and described in Vol, page, county recorder's records of Jackson county. Oregon: 50 feet; rate per foot \$1.05; amount \$52.50. Assessment No. 42-6 G Shirley	a time for hearing any such protests, which notice was given in accordance with said ordinance more than ten days before the beginning of the con- struction of said sewer, but no pro- tosts against said construction or	Cottage Home addition to the City of Medford, Ore. Frontage 79 feet on the west side of Cottage street, and described in Vol. 72, page 593, county recorder's records of Jackson county.	the way the goods are displayed.	Also 17 acres, 14 acres comm cial fruit bearing orchard, 2 mi from Talent; \$10,000, one-half time. \$589 Acre.
eby is assessed the amount set is osite each description for the cort aying said water main. HESSMENT FOR A SIX-INCL VATER MAIN ON SOUTH IVY TREET FROM NINTH STREET O SOUTH CITY LIMITS. Assessment No. 1—Patrick Dailey	Assessment No. 21—Elizabeth M. Smith. North 50 feet of the parcel of land marked DO on the map of he city of Medford, Oregon: front- age 50 feet on the west side of South fvy street, and described in R-101; a0 feet; rate per*foot \$1.05; amount	the east side of South Ivy street, and described in Vol, page, county recorder's records of Jackson county. Oregon: 50 feet; rate per foot \$1.05; amount \$52.50. Assessment No. 42-G. G. Shirley.	a time for hearing any such protests, which notice was given in accordance with said ordinance more than ten days before the beginning of the con- struction of said sewer, but no pro- tests against said construction or assessment of the cost thereof was	Cottage Home addition to the City of Medford, Ore. Frontage 79 feet on the west side of Cottage street, and described in Vol. 72, page 593, county recorder's records of Jackson county. Oregon. 79 feet; rate per foot, 88c;	the way the goods are displayed. You will imagine that you are in one of the big city markets.	Also 17 acres, 14 acres comm cial fruit bearing orchard, 2 mi from Talent; \$10,000, one-half time. \$589 Acre. Also 80 acres fine timber, \$20
eby is assessed the amount set oslie each description for the cost aying said water main. HESSMENT FOR A SIX-INCI VATER MAIN ON SOUTH IVY STREET FROM NINTH STREET O SOUTH CITY LIMITS. Assessment No. 1—Patrick Dailey 6, block 75, original townsite of dimensional commencements.	Assessment No. 21—Elizabeth M. Smith. North 50 feet of the parcel of land marked DO on the map of he city of Medford, Oregon: front- age 50 feet on the west side of South fvy street, and described in R-101; 50 feet; rate per*foot \$1.05; amount \$52.50. Assessment No. 22—Elizabeth M.	the east side of South Ivy street, and described in Vol, page, county recorder's records of Jackson county. Oregon: 50 feet; rate per foot \$1.05; amount \$52.50. Assessment No. 42-G. G. Shirley. A parcel of land commencing at the southeast intersection of South Ivy	a time for hearing any such protests, which notice was given in accordance with said ordinance more than ten days before the beginning of the con- struction of said sewer, but no pro- tests against said construction or assessment of the cost thereof was made by anyone and said sewer was.	Cottage Home addition to the City of Medford, Ore. Frontage 79 feet on the west side of Cottage street, and described in Vol. 72, page 593, county recorder's records of Jackson county. Oregon. 79 feet; rate per foot, 88c; amount, \$69.52.	the way the goods are displayed. You will imagine that you are in	Also 17 acres, 14 acres comm cial fruit bearing orchard, 2 mi from Talent; \$10,000, one-half time. \$589 Acre. Also 80 acres fine timber, \$200 one-half down.
eby is assessed the amount set is only on the cost of the cost aying said water main. BESSMENT FOR A SIX-INCL VATER MAIN ON SOUTH IVY TREET FROM NINTH STREET TO SOUTH CITY LIMITS. Assessment No. 1—Patrick Dailey 6, block 75, original townsite of city of Medford, Oregon: frontage feet on the west side of South Iv-	Assessment No. 21—Elizabeth M. Smith. North 50 feet of the parcel of land marked DO on the map of the city of Medford, Oregon: front- age 50 feet on the west side of South tvy street, and described in R-101; 50 feet; rate per ^{\$} foot \$1.05; amount \$52.50. Assessment No. 22—Elizabeth M. Smith. South 50 feet of the parcel of land marked DO on the map of	the east side of South Ivy street, and described in Vol page, county recorder's records of Jackson county. Oregon: 50 feet; rate per foot \$1.05; amount \$52.50. Assessment No. 42—G. G. Shirley. A parcel of land commencing at the southeast intersection of South Ivy and Twelfth streets and running thence south along the east line of	a time for hearing any such protests, which notice was given in accordance with said ordinance more than ten days before the beginning of the con- struction of said sewer, but no pro- tests against said construction or assessment of the cost thereof was made by anyone and said sewer was, by said Council, ordered constructed. And, whereas, the cost of the con-	Cottage Home addition to the City of Medford, Ore. Frontage 79 feet on the west side of Cottage street, and described in Vol. 72, page 593, county recorder's records of Jackson county. Oregon. 79 feet; rate per foot, 88c; amount, \$69.52. Assessment No. 18—Platt J. Van Dusen. East half of lot 7, block 2.	the way the goods are displayed. You will imagine that you are in one of the big city markets. NEW GOODS Our stocks are virtually new in	Also 17 acres, 14 acres comm cial fruit bearing orchard, 2 mi from Talent; \$10,000, one-half time. \$589 Acre. Also 80 acres fine timber, \$200 one-half down. \$25 Acre.
eby is assessed the amount set i osite each description for the cost laying said water main. SESSMENT FOR A SIX-INCL WATER MAIN ON SOUTH IVY STREET FROM NINTH STREET TO SOUTH CITY LIMITS. Assessment No. 1—Patrick Dailey 6, block 75, original townsite of city of Medford, Oregon; frontage feet on the west side of South Ivy eet, and described in Vol. 42, page	Assessment No. 21—Elizabeth M. Smith. North 50 feet of the parcel of land marked DO on the map of the city of Medford, Oregon: front- age 50 feet on the west side of South ivy street, and described in R-101; 50 feet; rate per foot \$1.05; amount \$52.50. Assessment No. 22—Elizabeth M. Smith. South 50 feet of the parcel of land marked DO on the map of the city of Medford Oregon. front-	the east side of South Ivy street, and described in Vol, page, county recorder's records of Jackson county. Oregon: 50 feet; rate per foot \$1.05; amount \$52.50. Assessment No. 42-G. G. Shirley. A parcel of land commencing at the southeast intersection of South Ivy	a time for hearing any such protests, which notice was given in accordance with said ordinance more than ten days before the beginning of the con- struction of said sewer, but no pro- tests against said construction or assessment of the cost thereof was made by anyone and said sewer was, by said Council, ordered constructed. And, whereas, the cost of the con- struction of said sewer has been and	Cottage Home addition to the City of Medford, Ore. Frontage 79 feet on the west side of Cottage street, and described in Vol. 72, page 593, county recorder's records of Jackson county. Oregon. 79 feet; rate per foot, 88c; amount, \$69.52. Assessment No. 18—Platt J. Van Dusen. East half of lot 7, block 2. Cottage Home addition to the City	the way the goods are displayed. You will imagine that you are in one of the big city markets. NEW GOODS Our stocks are virtually new in	Also 17 acres, 14 acres comm cial fruit bearing orchard, 2 mi from Talent; \$10,000, one-half time. \$589 Acre. Also 80 acres fine timber, \$200 one-half down.

rate per foot \$1.05; amount \$52.50. Assessment No. 2—Patrick Dalley Lot 5, block 75, original townsite of the city of Medford, Oregon; front age 50 feet on the west side of South bo feet of the parcel of land the city of Medford, Oregon; front age 50 feet on the west side of South bo feet of the parcel of land bo feet of the parcel of land the cast side of South Ivy street, and bo feet of the parcel of land the cast side of South Ivy street, and bo feet of the parcel of land the cast side of South Ivy street, and bo feet of the parcel of land the cast side of South Ivy street, and the cast side of South Ivy street, and bo feet of the parcel of land the cast side of South Ivy street, and the street

much to move. In consequence we have opened

ne-half miles from Talent, Oregon; good well of water; young orchard of apples, mostly Newtowns and

lvy street, and described in Vol. 42 marked DP on the map of the city described in R-169; 60 feet; rate eral sewer of Jackson county, Oregon; 50 feet; on the west side of South Ivy street,

enkhouse. Lot 4, block 75, original townsite of the city of Medford, Ore gon: frontage 50 feet on the west cribed in Vol. 26, page 632, county recorder's records of Jackson county Oregon; 50 feet; rate per foot \$1.05; per foot \$1.05; amount \$52.50. amount \$52.50.

Assessment No. 4-George H Hendricks. Lot 3, block 75, original townsite of the city of Medford, Oreside of South Ivy street, and described in Vol. 63, page 20, county recorder's records of Jackson county Oregon; 50 feet; rate per foot \$1.05; amount \$52.50

Assessment No. 5-B. F. Mulkey, Lot 2, block 75, original townsite of the city of Medford, Oregon; frontage 50 feet on the west side of South ivy street, and described in Vol. \$1 page \$4, county recorder's records of Jackson county, Oregon; 50 feet, rate per foot \$1.05; amount \$52.50.

Assessment No. 6-Amelia Bunch. Lot 1, block 75, original townsite of the city of Medford, Oregon; frontage 50 feet on the west side of South Tvy street, and described in Vol. 77 page 514, county recorder's record of Jackson county, Oregon: 50 feet: rate per foot \$1.05; amount \$52.50.

Assessment No. 7-Sarah A, Harownsite of the city of Medford, Ore- tersection of the south line of Tweifth vey. Lot 6, block 74, original townsite of the city of Medford, Oregon; frontage 50 feet on the west side of South Ivy street, and described in Vol. 50, page 614, county recorder's records of Jackson county, Oregon; 0 feet; rate per foot \$1.05; amount mount \$52.50.

\$52.50. Assessment No. 8-Oregon & Cal-ifornia Land Co. Lot 5, block 74, original townsite of the city of Medownsite of the city of Medford, Ore-feet, rate per foot \$1.05; amount on; frontage 50 feet on the east \$52.50. ide of South Ivy street, and dos- Assessment No. 46-F. Larouche ford. Oregon: frontage 50 feet on

the west side of South Ivy street, and described in Vol. 51, page 348, county recorder's records of Jackson Oregon; 50 feet; rate per foot \$1.05; street 220 feet south of the intersection of the south line of Tweifth county, Oregon; 50 feet; rate per mount \$52.50. Assessment No. 20-First Free street and the east line of South Ivy

foot \$1.05; amount \$52.50. Methodist Church. Lot 7, block 71, street, and running , thence in a Assessment No. 9-Oregon & Cal-ifornia Land Co. Lot 4, block 74, iginal townsite of the city of Med. southerly direction along the east ord, Oregon: frontage 50 feet on ane of South Ivy street 50 feet; to east side of South Ivy street, and thence in an easterly direction 100 original townsite of the city of Medford, Oregoni frotage 50 feet on the west side of South Iry street, and described in Vol. 58, page 496, county feet; thence in a northerly direction coorder's records of Jackson county, 50 feet; thence in a westerly direction the City of Medford, Ore. Frontage described in Vol. 51, 348. -page county recorder's records of Jackson Oregon; 50 feet; rate per foot \$1.05; 100 feet; frontage 50 feet on the county, Oregon: 50 feat: rate per amount \$52.50. foot \$1.05; amount \$52.50. Assessment N

ifornia Land Co. Lot 3, block 74, site of the city of Medford, Oregon: ford, Oregon: frontage a0 feet on the

#mount \$52.50 Assessment No. 11-Oregon & Cal-I.ot 9, block 71, original townsite of only direction along said boundary fronta Land Co. (Lot 2, block 74, the city of Medford, Oregon, front- line 105 feet, more or less; thence \$73.92 original townsite of the city of Med- age 50 feet on the east side of South in a northerly direction 75 feet, more ford. Oregon: frontage 50 feet on the west side of South Ly street, and described in Vol. 51, page 345, county recorder's records and described in Vol. 51, page 345, county recorder's records of Jackson county recorder's records of Jackson county recorder's records of Jackson county for fort \$1.05; amount \$52.50 Assessment No. 12—Oregon & Cal-count frontage 50 feet on the east side fort full and the fort of the collection of assess-townsite of the city of Medford, Ore-count frontage 50 feet on the east side of county recorder's records of Jackson county recorder's records of Jackson county recorder's records of Jackson county for fort \$1.05; amount \$52.50 Assessment No. 12—Oregon & Cal-count frontage 50 feet on the east side of Jackson county, Oregon & Cal-townsite of the city of Medford, Ore-fort \$1.05; amount \$52.50 Assessment No. 12—Oregon & Cal-townsite of the city of Medford, Ore-fort \$1.05; amount \$52.50 Assessment No. 12—Oregon & Cal-townsite of the city of Medford, Ore-fort \$1.05; amount \$51.45. Section 2. It is hereby or-townsite of the city of Medford, Ore-fort \$1.92.50 Assessment No. 12—Oregon & Cal-town site of the city of Medford, Ore-fort \$1.05; amount \$51.45. ford, Oregon: frontage 50 feet on lyy street, and described in Vol \$3, or less; thence in a westerly direction Lot 10, block 1, Cottage Home addi-

ifornia Land Co. Lot 1, block 74. gon: frontage 50 feet on the east side dered and ordained that said sev-original townsite of the city of Med- of South Tyy street, and described in eral assessments and the liens there- Asses original townelle of the city of Med- of South Ivy street, and described in eral assessments and the liens there-ford, Oregon: frantage in feet on Vol as page 118, county recorder's of be entered in the lien docket of the west side of South ivy street, records of Jackson county, Oregon, said city, and that therefore notice the west side of South ivy street, records of Jackson county, Oregon; said city, and that thereupon notice Cottage Home addition to the City published three times in The Daily

page 508, county recorder's records of Medford, Oregon; frontage 50 feet per foot \$1.05; amount \$63. rate per foot \$1.05; amount \$52.50 and described in R-523; 50 feet; A parcel of land commencing at a street, and that the proportion of the tion to the City of Medford. Front-Assessment No. 3-Elizabeth Mo-rate per foot \$1.05; amount \$52.50 point on the east line of South Ivy cost of said sewer which each of said age 50 feet on the west side of Cot-Assessment No 24-F. Larouche, street 60 feet south of the southeast parcels of land should bear, based tage street, and described in Vol. 75. South 50 feet of the parcel of land intersection of South Ivy and Twelfth on the benefits derived respectively page 298 county recorder's records marked DP on the map of the city street, running thence in a southerly by said several tracts of land in the side of South Ivy street, and des- of Medford, Oregon; frontage 50 feet direction along the east line of South amount set opposite the description on the west side of South Ivy street, Lvy street 60 feet; thence in an east- of each parcel below, that each of and described in R-523; 50 feet; rate only direction 100 feet; thence in a said parcels is actually benefited in per foot \$1.05; amount \$52.50. northerly direction 60 feet; thence the amount set opposite its descrip-Assessment No. 25-Harry C. in a westerly direction 100 feet to tion below by the construction of said

Assessment No. 2.0 Harry the place of beginning; frontage 60 sewer, and that said several amounts and described in Vol. ... page ... of lot S, block 70, original townsite feet on the east side of South Ivy represent the proportional benefits of the city of Medford, Oregon; front- street, and described in R-169; 60 gon: frontage 50 feet on the west uge 75 feet on the east side of South feet; rate per foot \$1.05; amount sewer. And each of said parcels is ry street, and described in R-331; \$63. Assessment No. 44-Phillp B. feet; rate per foot \$1.05; amount

Crowley, A parcel of land commenc-378,75. Assessment No. 26-A, R. Rhodes, ing at a point on the east line of ot 9 and south 25 feet of lot 8, South Ivy street 120 feet south of

block 70, original townsite of the the intersection of the south line of city of Medford, Oregon; frontage Twelfth street and the east line of 5 feet on the east side of South Ivy street, and running in a southvy street, and described in Vol. 72, erly direction along the east line of age 47, county recorder's records of South Ivy street 50 feet; thence in Lot 3, block 1, Cottage Home addi-Iackson county, Oregon; 75 feet; an easterly direction 100 feet; thence in a northerly direction 50 feet;
Assessment No. 27-D B. Soliss. thence in a westerly direction 100
Lot 10, block 70, original townsite feet to the place of beginning; front-

f the city of Medford, Oregon: front- age 50 feet on the east side of South age 50 feet on the cast side of South Ivy street, and described in R-95; vy street, and described in Vol. 75, 50 feet; rate per foot \$1.05; amount \$211.20. age 356, county recorder's records \$52.50.

Assessment No. 45-Agnes Dalf Jackson county, Oregon: 50 feet; ate per foot \$1.05; amount \$52.50, laire. A parcel of land commencing Assessment No. 28-Lillian S. at a point on the east line of South doore. Lot 11, block 70, original by sireet 170 feet south of the in

on; frontage 50 feet on the east street with the east line of South ide of South Ivy street, and des-Ivy street, and running thence in an rihed in Vol. 48, page 592, county pasterly direction 100 feet; thence in recorder's records of Jackson county, a northerly direction 50 feet; thence Oregon; 50 feet; rate per foot \$1.05; in a westerly direction 100 feet to the place of beginning; frontage 50

Assessment No. 23-Lillian S feet on the east side of South lyy doore. Lot 12, block 70, original street, and described in R-507; 50

ribed in Vol. 48, page 592, county A parcel of land commencing at a ecorder's records of Jackson county, point on the east line of South Ivy

Assessment No. 31-Eliza J. Lew- described in R-532; 50 feet; rate Assessment No. 10-Oregon & Cal. is Lot S, block 71. original town- per foot \$1.05; amount \$52.50. ornia Land Co. Lot 3, block 74, site of the city of Medford, Oregon: Assessment No. 47-A. L. Marquis. original townsite of the city of Med. frontage 50 feet on the east side of A parcel of land commencing at a South ivy street, and described in point on the east line of South Ivy west side of South Ivy street, and Vol. 73, page 288, county recorder's street and running thence in a southdescribed in Vol. 51, page 248, county records of Jackson county. Oregon: erly direction along the east line of recorder's records of Jackson county, 50 feet; rate per foot \$1.05; amount South by street 49 feet to the south Oregon; 50 feet; rate per foot \$1.05; 352.50. Assessment No. 33-V. C. Lohr. Medford, running thence in an east-

Assessment No. 19-August Lawinches in size.

constructed on Cottage street from rentz. North 50 feet of the east half Assessment No. 43-G. G. Shirley, East Main street to south end of said of lot 8, block 2, Cottage Home addiof Jackson county, Oregon. 50 feet; rate per foot, SSc; amount, \$44. Assessment No. 20-Merrick &

Enyart. Lot 1, Merrick & Enyart tract on Cottage street. Frontage 50 feet on the west side of Cottage street ounty, Oregon. 50 feet; rate per of said several parcels from said oot. 88c; amount. \$44.

Assessment No. 21-Angus Machereby assessed in the amount set Donald. Part of lots 9 and 10, block opposite its description below for the Cottage Home addition to the City construction of said sewer. ASSESSMENT FOR A LATERAL of Medford, Ore. Frontage 100 feet

SEWER ON COTTAGE STREET on the west side of Cottage street. FROM EAST MAIN STREET TO and described in Vol. 58, page 423, THE SOUTH END OF THE county recorder's records of Jackson ounty, Oregon. 100 feet; rate per STREET. foot, 88c; amount, \$88. Assessment No. 1-L. B. Kent

Assessment No. 22 .- R. R. Hotchkiss. Part of lots 10 and 11, block tion to the City of Medford, Ore. Frontage 340 feet on the east side of 2. Cottage Home addition to the City ottage street, and described in Vol. of Medford. Ore. Frontage 50 feet , page 369, county recorder's rec- on the west side of Cottage street ords of Jackson county, Oregon. 240 and described in Vol. 72, page 264. feet: rate per foot, 88c; amount, county recorder's records of Jackson county, Oregon. 50 feet; rate per foot, 88c; amount, \$44.

Assessment No. 2-L. B. Kent. Assessment No. 23-J. C. Ward et Lot 18, block 1, Jackson's addition al. East half of lot 12 and southo the City of Medford, Ore. Frontage 120 feet on the east side of Cot- east 42 feet of lot 11, block 2, Cotage street, and described in Vol. 59, tage Home addition to the City of age 161, county recorder's records Medford, Ore. Frontage 100 feet on d Jackson county, Oregon. 120 feet; the west side of Cottage street, and rate per foot, SSc; amount, \$105.60. described in Vol. 69, page 520, county Assessment No. 3-Sarah C. recorder's records of Jackson county Lot 6, block 1, Cottage Oregon. 100 feet; rate per foot, 88c; Woody. Home addition to the City of Med- amount, \$\$\$.

ford, Ore. Frontage 66 feet on the .Assessment No. 24-Angus and Cure cast side of Cottage street, and de- Clara MacDonald. South 29 feet of cribed in Vol. 62, page 23, county lot 13, block 2, Cottage Home addirecorder's records of Jackson county, tion to the City of Medford, Ore. Oregon. 64 feet; rate per foot, 88c; Frontage 29 feet on the west side of amount, \$58.08. Assessment No. 4. F. A. Peil, Lot 52, page 600, county recorder's rec-

block 1. Cottage Home addition to ords of Jackson county, Oregon. 29 the City of Medford, Ore. Frontage feet; rate per foot, 88c; amount. 84 feet on the east side of Cottage \$25.52.

treet, and described in Vol. 70, page s7, county recorder's records of roth. North 50 feet of the east half HOT LAKE Jackson county. Oregon. 74 feet; of lot 13, block 2, Cottage Home adrate per foot, ssc; amount, \$73.92. dition to the City of Medford, Ore. Assessment No. 5-F. A. Peil. Lot Frontage 50 feet on the west side of block 1, Cottage Home addition to Cottage street, and described in Vol S4 feet on the east side of Cottage ords of Jackson county, Oregon. east side of South Ivy street, and street, and described in Vol. 10, page feet; rate per foot, SSc; amount, \$44. county recorder's records of Jackson county Oregon. 84 feet: Donald. North 75 feet of lot 14. 56e Oregon-Wash-rate per foot, 85c; amount. \$73.92 block 2, Cottage Home addition to Assessment No. 6-Amos Hilss the City of Medford. Ore. Frontage ington Railroad @ Lot 9, block 1, Cottage Home addi- 75 feet on the west side of Cottage ion to the City of Medford, Ore. street, and described in Vol. 52, page rontage \$4 feet on the east side of ottage street, and described in Vol. lackson county, Oregon. page 28, county recorder's ree- rate per foot, 88c; amount, \$66. ords of Jackson county, Oregon. 84 feet; rate per foot, SSc; amount, dered and ordained that said several

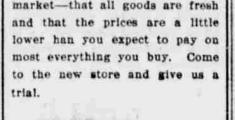
Assessment No. 7-Amos Bliss.

fresh from the crates.

Our treatment of our customers in the past assures their continued patronage and we wish to assure any who may contemplate starting to trade with this store that we will always guarantee that you get goods second to none in the market-that all goods are fresh

most everything

lower han you expect to pay on most everything you buy. Come to the new store and give us a



S. CENTRAL AVE.

PHONE MAIN 2711

Rheumatism

Your

Allen

Co.

Spitz: twelve and one-half acres in pears; two acres in peaches, etc. Frees young, from 1 to 3 years. Price \$8,750, one-half cash, balance to sult ourchaser.

36 acres-\$243 acre.

Forty acres; about 3 miles from Talent and Phoenix, Ore.; fruit land; 2 good springs, 5-room house, outulidings, small fruit, 5 acres cleared; good poultry ranch, over \$1000 of tanding timber; \$1200 down, balance on time to suit the buyer; only 350 an acre., Look all over the country and see if you can find a place so cheap.

Also 29 acres, orchard and alfalfa land; 2 1-4 miles south of Talent, Or.; 1300 young fruit trees, apples, peaches and pears; one acre in bearing; house, barn and outbuildings; all fenced, most of it being Page wire fence, 19-strand, rabbit tight; sub-irrigated and tiled; \$225 acre; over half down, the rest on time at per cent.

Also lands, alfalfa and fruit, from 20 to 800 acres. Write, enclosing stamps, or come and see me.



Agency Grand Union Tea Co.

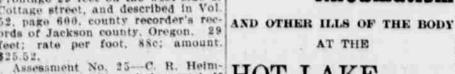
110 Tripp St. Phone 901

Teas, Coffees, Baking Powder, Spices, Soaps, Starch, etc. Orders taken.

Prompt Delivery

Offutt Rornes

Auto Co.



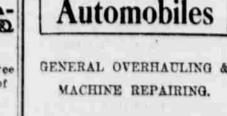
AS NATORIUM Hot Lake, Ore. 78, page 630; county recorder's rec-(The House of Efficiency) Assessment No. 26-Angus Mac

599, county recorder's records of Sells round-trip tickets, for for three feet; months, allowing \$6.00 worth of Section 2. And it is hereby or-

accommodation at the Sanatorium, a Portland and all assessments and the liens thereof be O.-W. R. & N. Stations entered in the lien docket of said city, and that thereupon notice be

General Passenger Agent, PORTLAND, OREGON.

Navigation Co.



Workmanship Guaranteed.

PHONE MAIN 6231.

"orner Central Ave, and 8th St

Medford, Or.

First-Class

