### MEDFORD MAIL TRIBUNE, MEDFORD, OREGON, WEDNESDAY, OCTOBER 26, 1910.

CITY NOTICES.	CITY NOTICES.	CITY NOTICES.	CITY NOTICES.	CITY NOTICES.	VERNSKINSKER REPERTER AND THE AND AND THE ADDRESS OF THE ADDRESS O
ORDINANCE NO. 396. An ordinance declaring the cost of Improvement of North Riverside ave-	frontage, 57.2 feet on the west side of North Riverside, and described in volume 74, page 37, county record-	with a line running north 66 degrees 23 minutes east 272 feet, more or less, from the beginning point; thence	feet north of the southeast corner of block 2 of Gallowny's addition to the said city, said point running thence	street 113.9 feet; thence north 121 feat;, thence west 113.9 feet to the east line of L. arel street; thence sont) 121 feet to the place of begin-	PLUM

street

amount \$427.00

\$247.66

Assessment No. 11.-T. B.

amount \$401.38

side of Laurel street, and described

South 50 feet of the north 194 fect

Assessment No. 14.-John White, South 166 feet cf lot

foot \$4.27; cmount \$708.82

Assessment No.15 .- Almira Wil-

city of Medford, Oregon; frontage

street, and described in Vol. 76, page

Assessment No. 16 .- Wm. Lucas.

tion

er's records of Jackson county, Ore nue from East Main street to Jackson gon, 57.2 feet, Rate per foot, \$5.38. street, and assessing the property benefitted therevy, and declaring such assessment, and directing the Amount, \$307.74. Assessment No. 8-H. L. Haskins.

entry thereof in the docket of the city liens The City of Medford doth ordain

6

corner of block 4 in Medford, and as follows:

from said point running thence south Section 1. That no protests hav-35 degrees 30 minutes east 110 feet; ing been filed against the improvethence north 54 degrees 30 minutes ment of North Riverside avenue from East Main St. to Jackson St., due no- east 100 feet to the west line of said county road; thence north 19 detice of the intention of the council to cause said improvement to be grees 10 minutes west along said west line of said county road 113.7 made having been given and said improvement having been ordered feet; thence south 45 degrees 30 made, the council has considered the minutes west 132 1-2 feet to the place of commencement; frontage matter and herewith ascertains the 113.7 feet on the west side of North probable cost of making such improvement to be the sum of Riverside avenue and described in volume 82, page 424, county record-\$13,818.53. er's records of Jackson county, Ore-gon; 113.7 feet. Rate per foot, \$5.38. Amount, \$611.71.

And said council further finds that the special and peculiar benefit accruing upon each lot or part thereof adjacent to said improvement and in just proportion to benefits, to be the respective amounts hereirafter set opposite the number or description of each lot or part thereof, and by declared to be the proportionate grees 30 minutes east 50 feet; thence share of each lot or part thereof, of the cost of such improvement, and is hereby declared to be assessed against said lot or parcels, respectively, the name appearing above each description being the name of the owner of such lot or parcel. minutes west along the line of 4th

ASSESSMENT FOR PAVING OF RIVERSIDE AVENUE NORTH FROM MAIN STREET TO JACKSON oTREET.

Jackson county, Oregon. 51.8 feet. Rate per foot, \$5.38. Amount. Assessment No. 1-Hubbard Bros. Lot 17, block 3, original townsite \$278.68. of the city of Medford, Oregon: frontage 141 feet on the west side of Lot 1 and 2, block 4, original town-site of the city of Medford, Oregon. North Riverside avenue, and described in volume -, page -, county re-corder's records of Jackson county, Frontage 105.5 feet on the west side of N. Riverside avenue and described Oregon; 141 feet. Rate per foot. in volume 74, page 512, county re-\$5.38 Amount, \$758.58. corder's records of Jackson county,

Assessment No. 2-J. E. Enyart. Lot 1, block 3, original townsite of the city of Medford, Oregon; front-age 141 feet on the west side of north Riverside avenue and described in Root. Lot 3. block 4, original townvolume 22, page 178, county record- site of the city of Medford, Oregon; er's records of Jackson county. Ore- frontage, 50.5 feet on the west side gon; 141 feet. Rate per foot, \$5.38. of North Riverside avenue, and de-Amount, \$758.58.

Assessment No. 3-J. G. Goble, A parcel of land commencing at the ty, Oregon; 50.5 feet. Rate per foot, southeast corner of the I. J. Phipps \$5.38. Amount, \$271.69. reservation in the city of Medford, Jackson county, Oregon, where 6th street intersects the county road; Henderson. Lot 4, S. part of lot 5. Mail Tribune, pursuant to an or block 4, original townsite of the city of the city council of said city. thence running in a northerly direcof Medford, Orogon; frontage 56.25 street 100 feet; thence in a westerly direction parallel with said Sixth — county recorder's recorder's recorder. street 100 feet; thence in a southerly direction parallel with the said county road to Sixth street 100 feet; thence in an easterly direction along the north line of Sixth street 100 feet to the place of beginning, being 100 feet square; frontage 100 feet on the side of North Riverside avenue, and described in Volume —, page —, county recorder's records of Jack-son county, Oregon; 100 feet. Rate per foot, \$5.38. Amount, \$538.00 Assessment No. 4—H. Humphrey

and S. L. Leonard. A parcel of land patrick. Lot 6, block 4, original commencing at a point on the west townsite of the city of Medford, Orecommencing at a point on the west boundary of the county road from which the northeast corner of block No. 3 in the original townsite of scribed in volume 27, page 349, coun-No. 3 in the original townsite of Medford, Jackson county, Oregon, ty recorder's records of Jackson bears south 28 degrees east 177.08 county, Oregon; 28 feet. Rate per feet thence north 28 degrees west 50 foot, \$5.38. Amount, \$150.64.

A parcel of land commencing at a point situated south 35 degrees 30 Ore; on. minutes east 110 feet from the south ,

\$5.38. Amount, \$2,329.54. Assessment No. 19-Medford Bldg. Oregon; 75 feet; rate per foot \$4.27; Co. A parcel of land beginning at amount \$320,25 the northeast intersection of Main

Section 2. The recorder of the city or a statement of the assessments reby made in the docket of city liens, and to give notice by publica-tion as required by the charter and ordinance No. 250 of said city, in the D diy Mail Tribune, a newspaper pubished and of general circulation in of Medford, Oregon, running along said city. The foregoing ordinance was pass-

Assessment No. 9-J. C. Jones. A

parcel of land beginning at a point

from which the south corner of block

4. Medford, Jackson county, Oregon,

bears north 35 degrees 30 minutes

west 60 feet; thence south 35 de-

north 54 degrees 30 minutes east

132.7 feet to the state road; thence

north 19 degrees 10 minutes west

along the line of said road 51 feet 8

inches; thence south 54 degrees 30

street 147 feet 4 inches to the place

of beginning. Frontage 51.8 feet on

the west side of North Riverside ave-

nue and described in volume 17, page 88, county recorder's records of

Assessment No. 10 .- S. S. Stine.

Oregon; 105.5 feet. Rate per foot,

Assessment No. 17 .--- C. E. Gaddis.

feet to the place of beginning, togeth-

a sewerage ripe from the east side

185, county recorder's records

Assessment No. 18 .- Natatorium

\$5.38. Amount \$567.59.

ed by the city council of the city of Medford, Oregon, on the 4th day of angles October, 1910, by the following 100 fee vote Welch aye, Merrick aye, Emerick

Demmer ayc.

Approved October 5th, 1910. W. H. CANON, Mayor. Attest ROBT. W. TELFER,

NOTICE.

To the owner, or reputed owner, of each parcel of property described in the foregoing ordinance, as named therein, and in the lien declared by said ordinance as recorded in the docket of city liens:

Assessment No. 11 .- Palmer and ing ordinance has been made and the lien therefor entered in the city lien docket, and that the same is due and you are hereby required to pay the same to the city recorder within ten

Mail Tribune, pursuant to an order

City Recorder.

### McIntosh Wants Fighters.

son county, Oregon. 56.25 feet. Rate per foot, \$5.38. Amount, \$302.63. MILWAUKEE, Wis., Oct. 26. Hugh MeIntosh, the Australian fight Assessment No. 13 .- L. F. Kirkpatrick. N. part of lot 5, block 4, orpromoter, through his American repiginal townsite of the city of Medford, resentative, H. S. Messier, today tel- \$4.27; amount \$478.24 Oregon; frontage 48.75 feet on the county, Oregon; 48.75 feet. Rate per foot, \$5.38. Amount, \$262.28.

Assessment No. 14 .-- L. F. Kirkgon. Frontage 28 feet on the west side of N. Riverside avenue, and de-

> **ORDINANCE NO. 397** An ordinance declaring the cost of

more or less, to the place of begin- thence east 100 feet, thence south ning; frontage 121 feet on the east ning. Frontage 433 feet on the east 100 feet to the place of beginning, side of Laurel street, and described in dde of N. R'verside avenne and de- and marked BX on the map of the Vol. 65, page 70, county recorder's cribed in volume -, page -, county said city; frontage 75 feet on the records of Jackson county, Oregon; ecorder's records of Jackson county, west side of Laurel street, and des-433 feet. Rate per foot, cribed in Vol 56, page 120 county re- \$516.67.

Assessment No. 18,---Otto H corder's records of Jackson county, Reichman. A parcel of land commencing at a point on the east line of

Assessment No. 5 .--- H. B. Harstreet and Riverlide avenue, running graves. A parcel of land beginning thence in a northerly direction along the east line of N. Riverside avenue, the city of Medford, Jackson county, 118.2 feet; thence in an easterly di- Oregon, at a point 100 feet north of rection 58.5 feet; thence is a souther- the southeast corner of block 2 of ly direction 95.5 feet; thence in a Galloway's addition to said city, and westerly direction 70 feet to the point from said point running thence west of beginning. Frontage 118.2 feet 100 feet; th nce north 25 feet thence street, and described in Vol 56, page

461, county recorder's records of fith. A parcel of land commencing Medford is hereby directed to en- Jackson county, Oregon; 25 feet; at a point on East Laurel street, 116 feet south of the northwest corner of rate per foot \$4.27; amount \$106.75 block 4, Galloway's addition to the Assessment No. 6 .- H. P. and Maud city of Medford, Oregon, and runn-Hargraves. A parcel of land be-ginning at the southeast corner of ing thence south along the east line of Laurel street 75 feet; thence east lot 2. Galloway's addition to the city 113.9 feet; thence north 75 feet; thence west 113.9 feet to the place of the north line of West Eighth beginning: frontage 75 feet on the east side of Laurel street, and desin westerly direc-100 feet; thence at right cribed in Vol. 56, page 548, county recorder's records of Jackson county easterly direction in a – 100 feet to the east side of said Oregon: 75 feet; rate per foot \$4.27 block 2: thence at right angles in a amount \$320.25 southerly direction 100 feet to the Assessment No. 20. -Leventing

aye, Wortman ayo, Elfert aye and place of beginning, and marked BW Redden. North 116 feet of block 4 on the map of the said city; frontage Galloway's addition to the city of 100 feet on the west side of Laurel street, and described in Vol 53, page Medford, Oregon, save and except therefrom that portion described un-15, county recorder's records of Jackder J on the map of said city; also, son county, Oregon; 100 feet; rate per foot \$4.27; amount \$427.00 all rights to a strip 10 feet wide along the north side of the above Assessment No. 7 .--- F. W. Weeks

withod promises; frontage 116 et al. A parcel of land commencing feet on the east side of Laurel street and described in Vol. ..., page ..., county recorder's records of Jackson with the northeast corner of block 3 in Galloway's addition to the city of county, Oregon; 116 feet; rate per Medford, Oregon, and running thence west 200 feet along West 8th street;

foot \$4.27; amount \$495.32 northwest corner Assessment No. 21. -School Dissaid lot 33, thence south 100 feet, trict No. 49. A parcel of land bethence east 20 feet; thence north ginning at the southwest corner of school lot in district No. 49; thence and marked A on the map of said south along Laur-1 street to the south city; frontage 100 feet on the west west corner of block 1. Galloway's side of Laurel street, and described addition to the city of Medford, Orein Vol. 38, page 71, county recordgon; thence east 150 feet along 8th er's records of Jackson county, Orestreet; thence along the Rogue River gon; 100 feet; rate per foot \$4.27; Valley railroad company north. 106 feet; thence west 200 feet along the

southwest corner of block 1,

way's addition to the city of Medford,

Oregon and running thonce east 113.9

feet; thence north 60 feet; thence

west 113.9 feet; thence south 60

feet to the place of beginning; front-

age 60 feet on the east side of Laurel

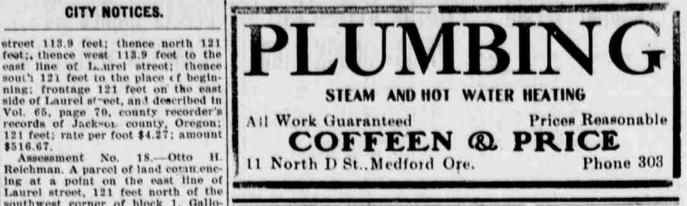
street, and described in Vol. 75, page

present school district lot of above Assessment No. 8 .- Margaret E. Gray. A parcel of land commencing district to the place of beginning, be-100 feet south of the northwest cor- ing in block No. 1 of Galloway's ner of block 3 in the Galloway's ad- addition to the city of Medford. dition to the city of Medford, Ore- the official plat thereof, now of recgon, thence east 200 feet; thence ord; frontage of 134 feet on the east south 112 feet; thence west 200 feet; side of Laurel street, and described thence north 112 feet to the place of in Vol. 40, page 159, county recordbeginning; frontage 112 feet on the er's records of Jackson county, Orewest side of Laurel street, and des- gon; 134 feet; rate per foot \$4.27; cribed in Vol. 40, page 616, county amount \$572.18.

Assessment No. 22 .- School Disrecorder's records of Jackson county, A parcel Oregon; 112 feet; rate per foot trict No. 45.

commencing at n land egraphed an offer to Frank Klaus, Al Kaufman, Packy McFarland and Ad Wolgast for a torus of England and Ad west side of Riverside avenue and egraphed an offer to Frank Klaus, Al described in volume 25, page 349, Kaufman, Packy McFarland and Ad county recorder's records of Jackson Wolgast for a tour of England and block 3, Galloway's addition to the ford, Oregon, and from said point possibly Australia, with the pros- city of Medford, Oregon, running running thence east 322 feet; thence peets of meeting many British fight- thence west 200 feet; thence south north 24 degrees and 30 minutes west 299.71 feet; thence west 150 58 feet; thence east 200 feet; thence north 58 feet to the place of begin- feet; thence south 244 fect to the ning: frontage 58 feet on the west place of beginning; frontage 244 feet bring about a match between Kauf- side of Laurel street, and described on the east side of Laurel street, and man and Jack Johnson in England. in Vol..., page ..., county recorder's described in Vol 14, page 63 county records of Jackson county. Oregon; records of Jackson county 58 feet; rate per foot \$4.27; amount Oregon; 244 feet; rate per foot \$4.27

amount \$1041.88



# FOR RENT

Only hotel in town of 1000 inhabitants on Southern Pacific railroad, Rogue River valley. Newly refurnished, papered, painted: equipment modern; baths, toilets, electric lights, hot and cold running water. Now doing business. CALL ON

ALDENHAGEN

ROGUE RIVER ELECTRIC COMPANY. 216 West Main St., Medford, Or.

## TO FRUIT GROWERS and Shippers to English Markets

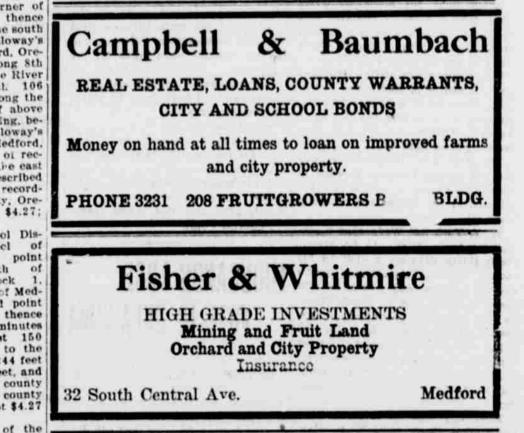
C Consign your fruit to "MESSRS. RIDLEY & HOULDING, Covent Garden, London.

Best market prices. Cash remitted day after sale, cabled if required.

[Sole agents in London for South Australian government consignments.

Our charges for selling, 5 per cent and 2 cents per box.

Agent in New York, W. N. WHITE & CO., 76 Park Place, Forwarding charges, 2 cents per box. These are the sole charges. Compare with other accounts.



DEAL ERS IN

Fresh Salted and Smoked Fish; Imported Cheese and Macaroni;

Walter Slayter & Co.

The P. & E. R. R. will soon be at

**Butte Falls, Oregon** 

We can then handle your orders. Place them now.

Write or Phone us for prices.

**Butte Falls Lumber Co.** 

River Fish Co.

PHONE 3621

to the You are hereby notified that the 100 feet to the place of beginning, assessment declared by the forego- and marked A on the map of said

City Recorder.

scribed in volume ---, page ---, coun-ty recorder's records of Jackson coundays from the service of this notice, which service is made by putlication of the foregoing ordinance and this Assessment No. 12 .- Mrs. O. W. notice three times in the Medford

ROBT. W. TELFER.

It is said that McIntosh hopes to

ience nort feet; thence south 50 degrees 30 min-54 degrees 30 minutes east 100 feet Frontage 50 feet on the west side of North Riverside, and described in volume 75, page 110; volume 33, page 238, county recorder's records of Jackson county, Oregon; 50 feet. the place of beginning, containing Rate per foot, \$5.38. Amount, 320 acres. Frontage 463 feet on the \$269.00

Assessment No. 5-School district ty recorder's records of Jackson coun-No. 49. A parcel of land commencty, Oregon; 463 6 feet. Rate foot, \$5.38. Amount, \$2,494.17. ing at a point 116 feet north, 35 degrees 30 minutes west from the Assessment No. 16 .- Elmira Vinsouthwest corner of the Phipp's recent. A parcel of land beginning at serve in the city of Medford and on a point 3.59 chains north and 1.28 the east line B street, and running thence north 35 degrees 35 minutes chains west of the northeast corner west along the east line of said street of block 3, in the city of Medford, 184.4 feet; thence easterly parallel and running thence north 22 degrees with 6th street 320 feet, more or less, west 5.34 chains; thence north 77 west 5.34 chains; thence north 77 degrees 30 minutes east 5.25 chains; to the west line of Riverside avenue; thence south 27 "ogrees 30 minutes thence southerly along the west line east 6.06 chains; thence south 68 deof said avenue 193 feet, more or less, to the southeast corner of those cer- grees west 5.56 chains to the place of thereof, and such amounts respecbeginning, containing 3.05 acres, subtain premises **deeded** by the grantors herein on the 5th day of June. 1906, to one James H. Toft, the deed thereject, however, to the right of way of the Medford city sewer, all of the for being of record in volume 59 of said described premises, save and except a certain portion thereof, herethe doed records of Jackson county. tofore deeded by the grantors here-Oregon, at page 571 thereof; thence westerly parallel with Sixth street 265 feet; more or less, to the place of beginning, excepting and reserving from the foregoing the said premises 25t' day of March, 1903, in the deed above referred to deed by the grant- records of Jackson county, Oregon, ors herein to said James H. Toft, the volume 47, at page 185 the leof, which said last mentioned property is heredeed therefor being of record in volume 59, at page 571 thereof; front-age 145 feet on the west side of N. from this conveyance. Frontage age 145 feet on the west side of N. Riverside avenue, and described in 326.6 feet on the east side of N. Riv-Volume 65, page 352, county record- e-side, and described in volume 47, er's records of Jackson county. Ore-gon: 145 feet. Rate per foot, \$5.38. of Jackson county. Oregon: 326.6 feet. Rate per foot, \$5.28. Amount, Amount, \$780.10.

Assessment No. 6-James Kent. \$1,757.11. A parcel of land commencing at the NE. intersection of Fifth street and Apple Street in the city of Medford, F. Adkins' northwest corner on the Jackson county, Oregon, and running thence in a northerly direction along east boundary og the county road from which the northeast comer of the east line of said Apple street 85 Block 3 in the town of Medford, feet; thence at right angles to the said east line of Apple street to the 13 degrees east 243.5 feet; thence west line of Riverside avenue; thence north 19 degrees 10 minutes west 50 in a southerly direction along the feet; thenco noth 67 degrees 45 said west line of Riverside avenue to minutes east 130 feet; thence 19 degrees 10 minutes east 56 feet t., B. F. the northwest intersection of Riverside avenue and Fifth street; thence Adkins north line; thence 29.6 feet; along the north line of Fifth street thence south 66 degrees west 103 59 feet to the place of beginning; frontage 88.38 feet on the west side er with the right and privilege to lay of North Riverside avenue, and described in volume 74, page 36, coun-ty recorder's records of Jackson county, Oregon: 88.38 feet. Rate per foot, \$5.38. Amount, \$475.48. Assessment No. 7-Wm. M. Smith. of the above described premises to the center of oBar Creek. Frontage 50 feet on the east side of N. Riverside, and described in volume 47,

page A parcel of land beginning at a point of Jackson county, Oregon; 50 feet. Rate per foot, \$5.38. Amount, in the east line of Apple street 85 feet north from the northeast inter-\$269.00. section of said Apple street and Fifth street in the city of Medford, Amusement Co. A parcel of land Jackson county, Oregon, and running thence at right angles with the said beginning at a point 118.2 feet north east line of Apple street to the west line of said diverside avenue; thence in a northerly direction along the west line of said Riverside avenue west line of said Riverside avenue. The said beginning point routins 57.2 feet; thence in a westerly direction to a point on the east line of Apple street 55 feet north of the beginning point; thence east 250 feet, more or less; thence south 14 degrees 36 min- direction slong the said east line of Apple street to the beginning point; thence south of intersection along the said east line of Apple street to the beginning point; thence south of intersection along the said east line of intersection along the said east line of Apple street to the beginning point; thence south of intersection along the said east line of intersection along the said east line of intersection along the said east line of intersection along the said east to a point of intersection along the said east to a point of intersection along the said east to a point of intersection along the said east to a point of intersection along the said east to a point of intersection along the said east to a point of intersection along the said east to a point of intersection along the said east to a point of intersection along the said east to a point of intersection along the north line of West 10th intersection along the north line of West 10th intersection along the north line of West 10th intersection along the said east line of along the north line of West 10th intersection along the north line of West 10th int

Assessment No. 15-I. R. Phipps. improvement of South Laurel street A parcel of land beginning to the place of beginning, and being tion 24, in township 37, south of thereof in the docket of city liens. what is known as the Phipp's reserve. range 2 west; thence east 70.14 THE CITY OF MEDFORD DOTH chains; thence north 36.25 chains; ORDAIN AS FOLLOWS:

thence west 52 chains; thence north 36.25 chains; thence west 18.14 chains; thence south 72.5 chains; to been filed against the improvement of South Laurel street from West Main street to West 11th street, due notice of the intention of the council to cause such improvement to be county recorder's records of Jackeast side of N. Riverside avenue, and described in volume 5, page 93, coun-

made, having been given, and said son county, Oregon; 92 feet; rate improvements having been ordered \$4.27; amount \$392.84 Rate per made, the council has considered the matter and herewith ascertains the probable cost of making such im-Oregon; frontage 94 feet, on the west provement to the sum of \$9437.75 And said council further finds that the special and peculiar bene- in Vol. 56, page 327, county recorfit accuring upon each lot or part der's records of Jackson county, Ore thereof adjacent to said improve- gon; 94 feet; rate per foot \$4.27; ment and in just proportion to benefits, to be the respective amounts hereinafter set opposite the number description of such lot or part  $\mathbf{n}$ tively are hereby declared to be the tion to the city of Medford, Oregon, proportionate share of each lot or and thence running south along the part thereof, and the cost of such improvement, and is hereby declared west at right angles 100 feet; thence name of the owner of such lot or parcel.

OF LAUREL STREET FROM MAIN TO ELEVENTH STREET: Assessment No. 1 .- S. A. White estate. North one-half of all of lot 1, block 8, Park addition to block 2, of Galloway's addition to the city of Medford, Oregon; front-Medford excepting (tract described age 50 feet on the west side of Lauin BY & BZ); frontage \$2 feet on rel street, and described in Vol 78 the west side of Laurel street, and page 131, county recorder's records described in Vol. 40, page 379, of Jackson county, Oregon; 50 feet; county recorder's records of Jackson rate per foot \$4.27; amount \$213.50 county, Oregon; 83 feet; rate per foot \$4.27; amount \$354.41. parcel of land commencing at B.

Assessment No. 2 .- Wm. M. Col- block 8 Park addition to the city of A parcel of land beginning at Medford, Oregon; frontage 166 feet vig. a point in the city of Medford, Ore- on the west side of Laurel street, and gon, 83 feet south of the northeast corner of block 2 in Galloway's ad- ty recorder's records of Jackson Jackson courty, Oregon, bears south dition to said city of Medford, and county, Oregon; 166 feet ; rate per running thence south on the west line of Laurel street 117 feet, thence west 100 feet; thence north 117 feet; thence east 100 feet to the place of feet on the east side of Laurel street beginning and marked BZ on the and 245.5 on the north side of West map of the said city; frontage 70 11 street, in the southwest corner of alley extending from Seventh street feet on the west side of Laurel street, block 6, Ga., oway's addition to the to Eighth street through block twenand described in Vol 61, page 368, city of Medford, Oregon; frontage ty (20) of the town (now city) county recorder's records of Jackson 169 feet on the east side of Laurel Medford, Oregon, be vacated, and Oregon; 70 feet; rate per county, foot \$4.27; amount \$298.90. Assessmentt No. 3.-C. L. Reames. Jackson county, Oregon; 169 feet;

A parcel of land beginning at a rate per foot \$4.27; amount \$721.63. point in the city of Medford, Jackson county, Oregon, 153 feet south A parcel of land on the northwest of the northeast corner of block 2, in Galloway's addition to the city of Medford, Oregon, and running thence south on the line of Laurel street 47 feet, thence 100 feet west, thence north 47 feet, thence east 100 feet to the place of beginning and marked

of the north and Riverside avenue, and said beginning point being situated on the cast line of North Riverside avenue, from said beginning point running north along the east line of said Riv-the place of beginning, and marked BY on the mip of the said city; front-age 47 feet on the west side of Laurel street, and described in Vol. 5, page 405, county recorder's rec-ords of Jackson county, Oregon; 169 feet; rate per foot \$4.27; umount 202, county recorder's records of \$721.63.

Assessment No. 10.-J. H. Daley. parcel of land beginning at the city of Medford is hereby directed west parallel with the line of Claim 89, in township 37, south of from West Main street to West 11th southeast corner of block 3. Galloway to enter a statement of t'o assess Sixth street, 104 feet; thence south range 2 west and claim beginning street and assessing the property be- addition to the city of Medford, Ore- ments hereby made in the docket of 28 degrees east 50 feet; thence north 16.74 chains west and 18 chains nefited thereby, and declaring such gon, and running thence north slong city liens, and to give notice by pub south of the southeast corner of sec- assessment, and directing the entry the west line of Laurel street, 92 lication as required by the charter feet; thence west at right angles 66 and ordinance No. 250 of said city. THE CITY OF MEDFORD DOTH feet; thence south at right angles 92 in the Daily Mail Tribune, a newspa feet to the north line of West Tenth per published and of general circula-

Section 1. That no protest having street; thence east along the north tion in the s'id city. The foregoing ordinance was passline of West Touth street 66 feet to the place of beginning' frontage 92 ed by the city council of the city of feet on the west side of Laurel street, Medford, Oreger, on the 4th day of October, 1910, by the following vote ,and described in Vol. ... page. Welch aye, Merrick aye, Emerick aye, Wortman aye, Eifert aye, and Demmer aye.

Approved October 5th, 1910. Alli-W. H. CANON son. North 94 feet of lot 1, block 8 Mayor Park addition to the city of Medford.

Atttest: ROBT. W. TELFER City Recorder.

NOTICE. To the owner, or reputed owner, of each parcel of property described in the foregoing ordinance, as named Assessment No. 12 .- S. L. Bennett therein, and in the Hen declared by A parcel of land beginning at a point 94 feet south of the northeast said ordinance as recorded in the corner of let 1, block 8, Park addidocket of city liens:

You are hereby notified that the assessment declared by the foregoing ordinance has been made and the lien east line of said lot 50 feet; thence therefor entered in the city lien dockto be assessed against said lot or north 50 feet; thence east 100 feet et, and that the same a due and you parcel respectively, the name appear-ing above each description, being the 50 feet on the west side of Laurel to the city recorder within ten days are hereby dequired to pay the came street, and described in Vol. 82, page from the service of this notice, which service is m; de by publication of the 311, county recorder's records of ASSESSMENT FOR THE PAVING Jackson county, Oregon; 50 feet: foregoing ordinance and his rotice OF LAUREL STREET FROM rate per foot \$4.27; amount \$213.50 three times in the Medford Mail Tri-Assessment No. 13 .- C. A. Hamlin, bune

ROBT. W. TELFER.

An ordinance vacating the north erly seventy-five (75) feet of the allay extending from Seventh street to shall attach to the lots bordering of Eighth street, through block twenty said portion of said alley, and all (20) of the town (now city) of right and title thereto shall vest in

Whereas, due notice of the pend-

The city of Medford doth ordain as follows:

Section 1. Whereas, there was described in Vol. 40, page 207, coun-

Section 1. Whereas, there 10, 1910, heretofore on September 10, 1910, city. The foregoing ordinance was pass The foregoing ordinance was pass presented to and filed with the city council of the city of Medford, Oreed by the city council of the city of Medford, Oregon, on the 19th day of gon, a petition signed by the First

son. A parcel of land fronting 169 National bank of Medford, Oregon, October, 1910, by the following a corporation, asking that the northvote: erly seventy-five (75) feet of the

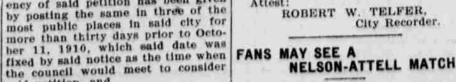
Welch absent, Merrick aye, Emerick absent, Eifert aye, Wortman aye, and Demmer aye

Rogue

117 NORTH FIR ST.

Fresh Oysters, Poultry and Eggs.

Approved October 20th, 1910. ty (20) of the town (now city) of W. H. CANON, Mayor. ency of said petition has been given Attest ROBERT W. TELFER, City Recorder.



yet to be heard from.

Haskins for health.

said petition, and Whereas, the council did meet at KANSAS CITY, Oct. 26.-Negotithe time and place fixed by said notions are on foot to match Abe Attice and did thereupon adjourn said meeting and the consideration of said tell and Battling Nelson here next month, it was announced today. An matter until this date, and Whereas, the council has on this attempt will be made to bring the date considered said matter and has determined that said petition should men together for ten rounds at the

most

vacated, that the same be vacated as prayed by said petition. Now therefore, it is ordained as aforesaid that the northerly seventyfive (75) feet of the alley extending from Seventh to Eighth street, through block twenty (20) of the Located in the exclusive high town (now city) of Medford, in Jackclass residence district of Medson county, Oregon, be, and the same is hereby vacated, and that the same

ford, close in and commanding a beautiful view of the city, in Conroy and Clancy's subdivision, lying between and adthe persons owning the property, in equal proportions , and the mayor and recorder are authorized to execute a deed therefor on behalf of the

joining East Main street and Reddy ... venue. If you are contemplating the building of a home it will pay you to investigate this proposition.

Residence

Lots

A. F. Barnett **JACKSON CO. BANK BLDG** 

MRS. ED ANDREWS. VOICE CULTURE, AT NATATORIUM TUES-DAYS AND FRIDAYS. **PHONE NO. 3952.** lightweight limit. Attell already has If you never "lose any time" practically consented, but Nelson is cept that spent in fruitlessly answer

ing want acs, you'll get along!

City Recorder.

ORDINANCE NO. 400.

Medford, Oregon.