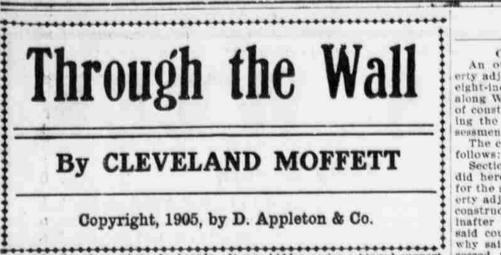
MEDFORD MAIL TRIBUNE, MEDFORD, OREGON, TUESDAY, MAY 10, 1910.

CITY NOTICES.



this Adolf Groener. In fact, i stop- and Groener must have overlooked it. ped there, and I talked to the woman | That was his second great mistake, who runs it, a sharp eyed young wid- It read. 'To my dear husband, Raoul, ow with a smooth tongue, and I saw from his devoted wife. Margaret, and the place where he works. It's a her little Mary.' You notice it says woodcarving shop, all right, and I her little Mary. That one word throws tailed to the men there. Papa Ti a flood of light on this case. The gool," he said impressively, "they all child was not his little Mary." tell a simple story. His name is Adolf Groener. He does live in Brussels, and the widow who runs the boarding house knows all about this giri Alice.

"Then something happened," went on the famous detective. "You see, I was waiting in the parlor of this boarding house for the widow to bring me my bill, and I happened to glance at a photograph she had shown me when I first came, a picture of Alice and herself, taken five years ago, when Alice was twelve years old. There was no doubt about the girl, and it was a good likeness of the widow. I now noticed that it had no photographer's name on it, which is unusual, and it seemed to me there was something oueer about the girl's hand. I went to the window and was studying



'I saw the place where he boards. It was hidden under a hinged support. "I see, I see," reflected the old man.

"And Allce? Does she know thatthat she isn't Alice?" "No."

"See here," suddenly said Coquenil; hurry back to Alice. Better take an of property described below is ad- the amount set opposite its descrip-suto. And, remember, Papa Tignol," jacent to and and benefitted by that tion below for the construction of auto. And, remember, Papa Tignol," he added in final warning. "there is certain lateral sewer eight inches in said sewer.

A few moments later, with Caesar and that the proportion of said cost A few moments inter, with Caesar bounding happily at his side, M. Paul cels of land is the amount set oppoentered the quieter paths of the great site the discription of each such parpark. With the dog at his heels M. Paul turned his steps toward a beauti is actually benefitted in the amount ful cool glade. Here he came into set opposite its description below by plain view of a company of ladies and the construction of said sewer, and gentlemen who, having witnessed the that said several amounts represent review, had chosen this delightful spot the proportional benefits of said sevfor luncheon. They were evidently eral parcels from said sewer. And Jackson county, Oregon; 100 feet, rich and fashionable people, for they each of said parcels is hereby as- rate per foot 63 cents; amount, \$63. had come as a coaching party on a very smart break, with four beautiful horses, and some in a flashing red and black automobile that was now drawn up beside the larger vehicle. Coquenil's interest was heightened when he overheard a passing couple say that these were the guests of no less a per- 6, son than the Duke of Montreuil, whose lavish entertainments were the talk of Paris.

(To Be Continued.)

CITY NOTICES.

NOTICE OF ELECTION Be it resolved by the city council addition to the city of Medford, Ore- commencement. Frontage 100 feet of the city of Medford, Oregon.

the city of Medford, and in and for the territory hereinafter described, has been ordered by said council to be held, and the same will be held on the 24th day of May, 1910, be-tween the hours of 9 o'clock, a. m. and 5 o'clock p. m., for the purpose tween the hours of 9 o'clock, a. m. following question:

Oregon; 141.44 feet, rate per foot beginning, and marked BT on th Shall the boundaries of the city of 63 cents, amount \$\$9.10. Shall the boundaries of the city of Me ford be altered by including therein the following described ter-therein the following described teraddition to the city of Medford, Ore- ty recorder's records of Jackson counritory, to-wit:

An ordinance assessing the prop-erty adjacent to and benefited by the Ordinance more than ten days be-feet on the south side of West 1211 eight-inch lateral sewer constructed fore the beginning of the construc- Street, and described in Vol. along West Eighth street for the cost tion of sald sewer, but no protests |---, county recorder's records of Jack of constructing the same and provid- against said construction or assess- son county, Oregon; 52 feet, rate ing the manner of carrying said as- ment of the cost thereof was made per foot 63 cents; amount \$32.76. by any one and said sewer was, by sessments into full effect. Assessment No. 15 .- Mrs. M. A The city of Medford doth ordain as said Council ordered constructed. Bullard. Lot 24, Emig's Addition t And, whereas, the cost of the con- the city of Medford, Oregon. Front-Section 1. Whereas, the council struction of said sewer has been and age 52 feet on the south side of did heretofore provide by ordinance hereby is determined to be the sum West 12th Street, and described in for the serving of the owners of prop- of \$724.50. Vol. -, page

erty adjacen, to and benefited by the Now, therefore, said city doth or-construction of the lateral sewer here-dain and declare that each parcel 52 feet, rate per foot 63 cents; inafter described to appear before of property described below is ad- amount \$32.76. said council and show cause, if any.

CITY NOTICES.

ORDINANCE NO. 328.

cel below, that each of said parcels

ASSESSMENTS FOR AN EIGHT

Assessment No. 1-Bullock.

by ordinance No. 250 of sal. city.

ROBT. W. TELFER.

NOTICE

ROBERT W. TELFER.

ORDINANCE NO. 327.

City Recorder.

City Recorder.

Attest:

docket of city Heas.

Mayor

INCH SEWER ON WEST EIGHTH

ige141.44 feet on the north side of

the city of Medford, Oregon; front- amount \$113.40.

of \$356,40.

of said sower.

amount \$89.10

jacent to and benefited by that cer-Assessmer: No. 16 .- Mrs. M. A why said property should not be astain lateral sewer six inches in size, Bullard. Lot 25, Emig's Addition to sessed for the construction of said constructed on West 12th Street, from the City of Medford, Oregon, Front sewer, and did fix a time for hearing Newtown to Peach, and that the age 52 feet on the south side of West any such protests, which notice was proportion of the cost of said sewer 12th Street, and described in Vol. given in accordance with said ordiwhich each of said parcels of land page -, county recorder's records o ance more than ten days before the should bear based on the benefits de- Jackson county, Oregon; 52 feet, rate sewer, but no protests against said rived respectively by said several per foot, 63 cents; amount \$32.76. beginning of the construction of said Section 2. And it is hereby orconstruction or assessment of the cost tracts of land in the amount set oppodered and ordained that said several thereof was made by anyone and site the description of each such parassessments and the liens thereof aid sewer was, by said council order- cel below, that each of said parcels be entered in the Liea Docket of is actually benefited in the amount ed constructed.

of the city of Medford, Oregon, Front-

said city, and that there pon notice And whereas, the cost of the con- set opposite its description below by given the owners or reputed ownstruction of said sewer has been and the construction of said sewer, and hereby is determined to be the sum that said several amounts represent ers of said property, and that the same be enforced and collected in the the proportional benefits of said sevmanner provided by the charter of Now therefore, the said city doth eral parcels from said sewer. And the said cit,' for the collection of "we've talked too much. You must ordain and declare that each parcel each of said parcels is hereby assessed assessments for the improvements of

the streets therein. Section 3. It is further ordered that the notice above provided fo

he added in final warning. There is constructed on West Eighth assessment FOR SIX-INCH LAT-be published three times in the Daily street from Elm to Washington street ERAL SEWER ON WEST Mail Tribune, a newspaper published be published three times in the Dally TWELFTH STREET, FROM and of general circulation in said SOUTH NEWTOWN TO SOUTH city, in the manner provided by Or-PEACH. dinance No. 250 of said cit-The foregoing ordinance was passed Assessment No. 1 .- Perry Wyn-

by the city council of the city of Med coop. The east 150 feet of the parcel marked BQ on the map of the city ford, Oregon, on the 3rd day of May of Medford, Oregon. Frontage 150 1910, by the following vote Emerick, aye; Welch, aye; Elfert feet on the north side of West 12th Street, and described in Vol 69, page aye; Merrick, aye; Demmer, aye; county recorder's records of Wortman, aye

Approved May 4, 1910 W. H. CANON, Mayor. sessed the amount set opposite its description below for the construction koop. The west 180 feet of the par-Attest: ROBT. W. TELFER, of land marked BQ on the map

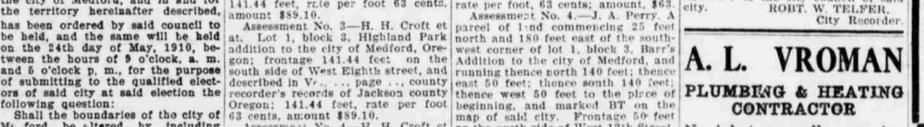
NOTICE

CITY NOTICES.

age 180 feet on the north side of To the owner or reputed owner STREET, FROM WASHINGTON West 12th Street, and described in of each parcel of property described STREET TO ELM STREET. Vol. 74, page 39, county recorder's in the foregoing ordinance, as named Lot records of Jackson county, Oregon. therein, and in the Hen declared by block 1. Highland Park addition to 180 feet; rate per foot 63 cents; said ordinance as recorded in the docket of city Hens.

Assessment No. 3 .--- E. S. Tull. You are hereby notified that the West Eighth street, and described in parcel of land commencing 25 feet assessment declared by the foregoing Vol. . . page . . , county recorder's north and 230 feet east of the south-records of Jackson county, Oregon; west corner of lot 1, block 3, Barr's Hen therefor entered in the City Lien 141 feet, rate per fool 63 cents, Addition to the city of Medford, and Docket, and that the same is now due running thence north 140 feet; thence and you are hereby required to pay

Assessment No. 2-H. H. Croft et east 100 feet; thence south 140 feet; the same to the city recorder within ten days from the service of this notice, which service is made by pubgon; frontage 141.44 feet on the on the north side of West 12th lication of the foregoing ordinance That notice is hereby given north side of West Eighth street, and Street, described in Vol. 71, page and this notice three times in the That notice is hereby given north side of West higher an ounty for county 100, county recorder's records of Medford Mail Tribune, pursuant to that a special election in and for records of Jackson county, Oregon; Jackson county, Oregon; 100 feet, an order of the city council of said 141.44 feet, rate per foot 63 cents, rate per foot, 63 cents; amount, \$63. city, Assessment No. 4.-J. A. Perry, A ROBT. W. TELFER.



No jeb teo small, none too large. Twenty-five years'



TOM MOFFAT

"TOU COWARDS: YOU HAVE KILLED MY DOG!"

the picture with my magnifying glass when I heard the woman's step outside, so I slipped it into my pocket.

"As soon as I was outside I jumped into a cab and drove to the principai photographers in Brussels. There were three of them, and at each place I showed this picture and asked how much it would cost to copy it. The first two were perfectly businesslike. but the third man gave a little start and looked at me in an odd way. I made up my mind he had seen the plcture before, but couldn't get anything out of him. From here 1 drove straight to police headquarters and had a talk with the chief. An hour later that photographer was ready to tell me the innermost secrets of his soul. He told me he made this picture of Alice and the widow only six weeks ago."

"Six weeks ago!" stared the other. "But the widow told you it was taken five years ago. Besides, Alice wasn't in Brussels six weeks ago, was she?" "Of course not. The picture was a

fake, made from a genuine one of Alice and a lady, perhaps her mother. This photographer had blotted out the lady and printed in the widow without changing the pose. It's a simple trick in photography."

"You saw the genuine picture?" "Of course-that is, I saw a reproduction of it which the photographer made on his own account. He suspected some crooked work, and he didn't like the man who gave him the order." "You mean the woodcarver?"

Coquenil shrugged his shoulders. Call him a woodcarver, call him what you like; he didn't go to the photographer in his woodcarver disguise. He went as a gentleman in a great hurry and willing to pay any price for the work.

"And the smooth young widow lied?" "Lied!" snapped the detective sav-

agely. "I should say she did." "Then," cried Tignol excitedly-"then Groener is not a woodcarver?"

"He may be a woodcarver, but he's a great deal more. He-he"- Coquenii hesitated, and then, with eyes blazing and nostrils dilating, he burst out: "If I know anything about my business he's the man who gave me that left handed jolt under the heart. He's the man who choked your shrimp photographer. He's the man who killed Martinez!"

"Name of a green dog!" muttered Tignol.

Coquenil went on, "He isn't her cousin, and she isn't Alice, and he will be at Bonneton's house tomorrow." "Wha-at?"

"Her name is Mary, and he is her stepfather."

"How do you know that?"

Coquenti smiled. "I found an inscription on the back of that Brussels photograph-I mean the genuine one.

ner of section 36, township 37, south side of West Eighth street and cents; amount \$31.50. range 2 west of the Willamette mer-idian; thence south on the east line recorder's records of Jackson county al. The west one-half of lot 1, block of said section 36 to the north line Oregon: 141.44 feet, rate per foot of donation land claim No. 85, in 63 cents, amount \$9.10. said town and range; thence west along the north line of said donation land claim No. 85 and donation and ordained that the several said tice of the recorder of conveniences land claim No. 84, of said town and assessments and the liens thereof be for said county and state (now exrange to the northwest corner of entered into the lien docket of said donation iand claim No. 84: said city, and that thereupon notice BW, BX and BY) and matked BU said donation iand claim No. 84; haid city, and that thereupon notice on the map of said city. Frontage thence north to the north line of said be given the owners or reputed own-180 feet on the north side of West ers of said property, and that the section 36, being the present boundsame be enforced and collected in ary of said city of Medford; thence east along said north line of said the manner provided by the charter

of said city, to place of commence-ment; all in Jackson county, thegon. the streets therein. The following are hereby designated as the places in said city at which the polls will be open within said city:

First ward - Commercial Club DOME.

Second ward-Nash hotel. Third ward-City hall.

assed by the city council of the city The following is hereby designated as the place in the territory above described at which the polls will be of May, 1910, by the following vote: of Medford, Oregon

Fourth house from south city limits, on west side of county road Wortman, sye. extending s ath from the crc of Approved May 4, 1910. W. H. CANON,

Newtown street in said city. The following have been and here-by are, appointed and designated as judges and clerks of said election First ward in said city-L. L. Da mon. judge; G. P. Lindley, judge and clerk; C. W. Davis, judge and clerk. Second ward in said city—L. B. Warner judge; J. Bellinger, judge

and clerk; William Ulrick, judge and clerk Third ward in said city-M. F. Mc Cown, judge; Scott Davis, judge and clerk; H. B. Cady, judge and clerk. In the territory heretofore described-C. W. Rinaberger, judge; R. A. Johnson, judge and clerk William

Murray,, judge and clerk. The electors of said city of Medford, and the electors of the terrihereinbefore described, are tory hereby invited to vote on said proposition by placing upon their ballows, "for annexation" or "against annexation" or words equivalent thereto.

Resolved further, that this notice be published in the daily Mail Trisaid city bune, a newspaper of general circuletton in said city of Medford, and in territory above described, for a perlod of four weeks prior to such election, and also four copies thereof be posted in four public places in said city, and four public places within the territory above described, for a the six-inch lateral sewer conlike period, by the city recorder or and providing the manner of carry-ing said assessments into full effect. under his direction.

The foregoing resolution was passed on the 19th day of April, 1910, by the following vote: as follows: Merrick, aye; Emerick. absent; Wortman, aye; Eifert, aye; Dem-mer, aye; Welsh, aye.

Approve	ed, April	20. W.	1910. H. CANON,
Attest:			Mayor.
28110001	ROBT.		TELFER, ty Recorder.
		-	

Commencing at the northeast cor- gon: frontage 141.44 feet on the ty, Oregon; 50 feet, rate per foot 63

268.

col

3. Barr's Addition to the City of Medford, Oregon, as the same appears of Section 2. And it is hereby ordered the recorded plat thereof in the of-

12th Street, and described in Vol 78, page 67, county recorder's rec east along said north line of said the manner provided by the charter ords of Jackson county. Oregon: 155 of said city to place of commence- the sessments for the improvement of \$97.65.

Assessment No. 6 .- G. M Ander Section 3. It is further ordered Lot 1, Emig's Addition to the hat the actice above provided for of Medford, Oregon. Frontage published three times in the Med-20 feet on the south side of West ord Mail Tribune, a newspaper pub-12th Street, and described in Vol. 77, page 112, county recorder's reclished and of general circulation in said city, in the manner provided ords of Jackson county, Oregon; 70

feet, rate per foot 63 conts; amount foregoing ordinance was \$44.10. Assessment No. 7 .- Adam Emig of Medford, Oregon on the 3rd day Lot 16, Emig's Addition to the city

Frontage 52 Emerick ave, Welch aye, Mer-ick, aye; Elfert, aye; Derimer, aye; Street, and described in Vol --, page

, county recorder's records of Jackson county, Oregon: 27 feet, rate per foot 63 cents; amount \$15.01.

Assessment No. 8 .- Adam Emig. Lot 17. Emig's Addition to the city of Medford, Oregon. Frontage 52 feet on the south side of West 12th Street, and described in Vol. Dage -, county recorder's records of Jack-

To the owner or reputed owner of son County, Oregon; 52 feet, rate ach parcel of property described per foot 63 cents; amount \$32.76. Assessment No. 9 .--- Adam Emig in the foregoing ordinance, as named Lot 18, Emig's Addition to the city herein, and in the lien declared by

of Medford, Oregon. Frontage 55 id ordinance as recorded in the feet on the south side of West 12th Street, and described in Vol. ---, page ---, county recorder's records of Jack-You are hereby notified that the ssessment declared by I'e foregoson County, Oregon: 52 feet, rate per ing ordinance has been made and the foot 63 cents; #mount \$32.76.

in therefore entered in the city lien Assessment No. 10 .- Adt m Emlg. cket, and that the same is due, Lot 19, Emig's Addition to the city and you are hereby required to pay of Medford, Oregon. Frontige 52 the same to the city recorder's office feet on the south side of West 12th within ten days from theservice of Street, and described in Vol. ---, page this notice, which service is made county recorder's records of Jack publication of the foregoing orson County, Oregon; 52 feet, rate per n the Medford Mail Tribune, pur-

Assessment No. 11.-Adam Emig. suant to an order of the city council Lot 20. Emig's Addition to the City of Medford, Oregon. Frontage 52 feet on the south side of West 12th Street, and described in Vol. ---, page , county recorder's records of Jack-

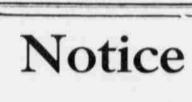
An ordinance assessing the son county, Oregon; 52 feet, ra operty adjacent to and benefited foot 63 cents; amount \$32.76. son county, Oregon; 52 feet, rate per

Assessment No. 12 .- Adam Emig ructed along West 12th Street for Lot 21. Emig's Addition to the city e cost of constructing the same of Medford, Oregon. Frontage feet on the south side of West 12th Street, and described in Vol. county recorder's records of Jack The City of Medford doth ordain ion county, Oregon; 52 feet, rate per

Section 1. Whereas, the Council foot 63 cents; amount \$32.76. Assessment No. 13 .- Adam Emig did heretofore provide by ordinance Lot 22. Emig's Addition to the cit; for the service of the owners of property adjacent to and benefited by of Medford, Oregon. Frontage 52 the construction of the lateral sewer feet on the south side of West 12th hereinafter described to appear be-fore said council and show cause, if _____, county recorder's records of Jackany, why said property should not he son county, Oregon; 52 feet, rate per assessed for the construction of said foot 63 cents; amount \$32.76.

sewer, and did fix a time for hear- Assessment No. 14 .- Adam Emig.

practical experience. Office 113 South Front Street. Phone 2751.



The old established Medford

Bakery and Delicatessen have

again resumed business with

new men, better goods, prompt

service. Everything up-to-date.

Our motto is to please our pat-

rons. Give us a trial. Re-

A. F. REINKING & Co.

SOUTH CENTRAL AVE

PHONE MAIN 2252.

(Successor)

We are fully equipped to take

care of all your auto troubles.

ACCESSORIES.

We carry a full line of Auto

Accessories, including the fa-

mous AJAX TIRES-guaran-

We have three of the most

expert machinists in Southern

Oregon. There is nothing

about a GAS ENGINE that we

cannot fix if it can be fixed at

Wm. E. Stacy

Call at Garage, Eighth, Between

C and Front Streets.

Stacey's

Garage

Medford

Auto

Auto

Garage

teed for 5000 miles.

all

spectfully,

A SNAP IN ORCHARD LAND

PHONE 2431

One hundred and sixty acres of free red soil, 10 to 39 feet depth two wells, about 25 acres cleared; a very gradual south hill slope; one-half mile from postoffice, less than one-fourth mile from school and seven and one-half miles southwest of Jacksonville. Only +30 per acre. Call on or address

WEST SIDE STABLES

JOE THOMAS

MEDFORD, OREGON

. GRAPE STREET

Sit Up and Take Notice

222 SOUTH HOLLY STREET.

For a few days only we can quote you these prices on the following properties:

A Ten Acre- Tract, only one mile out, 4 acres of alfalfa, some trees, and all under ditch, at the price of \$2500.

A Ten-Acre Tract, almost ready for subdivision. principally Newtown and Spitz; some peaches and pears, 6 and 7 years old, at a price of \$700 per acre. This property is only one-half mile from city and can't be beat for the price.

36 Acres—18 just coming into bearing, with peach fillers, well loaded, above frost line, and one of the finest places in the valley; good deep soil and plenty of water; price \$12,500; \$5000 will handle this.

17 Acres-Full bearing trees, 9 to 12 years old, principally Newtowns and Spitz; some buildings; price \$600 for only three days more; terms.

House and Lot-A fine piece of property; six rooms, two closets and all other improvements; for a few days at \$2000; they are asking over \$2000 for lots in this section.

A Business Block-If you are looking for an investment, investigate this. Let us show you the best buy in the city.

We have vacant lots, houses to rent, vacant and furnished.

Grazing Lands-Stump lands in any size tract you are looking for. Remember, we have what you want.

WEST COAST REALTY CO. 232 EAST MAIN STREET