

The healthy woman need not fear the change which comes as the beginning of life's autumn. It is the woman who is worn out, run down and a sufferer from womanly diseases who naturally dreads the change of life. This is the critical period of woman's life, and the prevalence of womanly diseases makes it the duty

of every wom an who would avoid unnecessary suffering to take especial. The ills which yex so many

The ills which vex so many women at the change of life are entirely avoided or cured by the use of Dr. Pierce's Pavorite Prescription. It makes weak women strong, and enables the weakest to pass through this trying change with the tranquility of perfect health.

"I have been a very healthy woman, and this time has been very healthy woman, and this time has been very healthy woman, and this time has been very heard with me, writes Mrs. Maggie Morris, of Munkon Station. Clearfield Co. Fa., Box to 'I am come to the time of change of life, and I have been sick a great deal of and on. When Mrs. Hemmis moved beside me I was sick in bod, and when she came to see me and we were infliding over our stokensa. Mrs. Hemmis tolk me to try Dr. Pierce's Favorite Prescription and Golden Medical Discovery, also: Pelieta.' I got her to bring me a bottle of each from the drug store and I used them. They fift me a great deal of good, and I got two more bottles of Favorite Prescription.' I never awe such a wonderful cure. Before I commenced your remedies I was good for nothing; was in such misery I hardly kene what to do with myself and feel well."

Dr. Pierce's Pleasant Pellets are easy Dr. Pierce's Pleasant Pellets are easy and pieasant to take.

SHERIFFS' SALE FOR DELIN QUENT TAXES.

QUENT TAXES.

By virtue of a warrant duly issued by the County Clerk of the County or Josephine, and State of Oregon, in the name of the state of Oregon, and under the seal of the County Court of said Josephine County, dated the 24 day of February, 1903, commanding me, the Sheriff of said Josephine county, to levy upon the goods and chattels of the delinquent tax payers named in the said tax roll, and if no goods or chattels be found, then to levy upon the real property of such delinquents as set forth in said tax list, or so much thereof as shall be necessary to satisfy the amount of taxes charged in said tax roll, with costs and expenses of sale.

Notice is therefore hereby given that I did, on the 19th day of November, A. D. 1903, being unable to find any personal property on the county, described in said list as the property of which to make the said delinquent taxes, levy upon the following described in said list as the property of said delinquent tax payers, so named in said list, and herein set opposite

said delinquent tax payers, so nan in said list, and berein set opposite the said description of said property, and will on

SATURAY, DECEMBER 19, 1966
between the hours of nine o'clock in the forenoon and four o'clock in the atternoon of said day to-wit: at ten o'clock in the forenoon of said day, o'clock in the forenoon of said day, at the front door of the connty court at the fro the forenoon and four o'clock in the atternoon of said day to-wit: at ten o'clock in the forenoon of said day, at the front door of the county court house, in Grauts Pass, in said county and state, sell the property or so much thereof as may be necessary to satisfy the taxes so charged and costs, at public auction to the highest bidder for cash, to pay the taxes so charged in said list and herein set opposite the description of the property so charged and so to be sold, together with the costs and epxenses of sale thereof, to-wit:

Long, Mary—Beginning 603.4 feet w of 1-4 section cornar between sections 19 and 20, run s 670 fest, w 65 feet, section 19, township 36 s, r 5 w of w m.

McAllister, Carrie and L.W—west ½ of southwest 1-4 section 28, township 37 south, range 5 west of Williamette meridian.

McMains, W. H.—North ½ of

Aden, John-Ditch and water right from Limpey creek and ditch and water right from Shan creek

Alfred, W. H.-Lot I in block D in the Boundary Line addition to the town of Grants Pass Boalich and Allen—N W ½ of the S W ½ of section 29, township 36 S, R 5 W or W M

Bolt and Kubli-The undivided 56 interest in S E 54 of S E 54 of section 34, town-ship 38 S, R 5 W and the S W 54 of S W 54 of sec-tion 35 township 38 S, R

Bennett, C. — Lots t and 2, in block 39, in the railroad addition to Grants

Boynton, H. L.—Begin 54 chains E of SE corner of SW14 of NW14 ran W 7,645 chains, N 5,76 chains, E 9.745 chains, S 23 degrees, W 6.82 chains, less 25g acres to J. R. Hale, containing 214 acres more or less... Brower, Grant -8 16

NE & section 1, township 88 S, R 5 W, of W M Burkhalter, Chas.—Lot 4 in block S, in Bourne's first addition to Grants Pass Geo.-Stratton creek

ditch and water right. Chessmore, A. H.—E\(\) of SE\(\) section 4, township 36 S, R 5 W of W M.

Clark, T. J. - Upper ditch and water right from Reuben creek, Lower ditch and water right from Reuben

Connor and Smith-Ditch and water right from Red Dog creek, pipe, glants, etc. tser, J. W.—NE₄ of NE₃₄ of section 3, lown-ship 39 S, R 5 W of W M. Croxton, Mrs. N L.—Begin 60 feet E and 93.79 rods

of NE 34 of section 17, ran E 23.72 rods, S 4.74 rods, W 32.72 rods, N 4.74 rods section 17 township 36 S, R 5 W of W M Darkis, Wm., Est. —W 14 of N E 14 and E 15 of N W14 of section 35, township 10 S, R S W of W M

Daylot, Eva S.—E¹₂ of SE 1, S.W.¹₂ of S.E.¹₂ and S.E.¹₃, of S.W.¹₂, section 20, town-ship 26 S. R. 6. W of W.M.

Downer, Huntington-Lot 5 in block 88, in the Origin-al townsite of Grants Pass

Durham and Croasoffia—SE1, of SW14, section 13, and W15 of NW14, NE14 of NW14 and 15 mile flume section 24, all in township SS S, R h W of W M

Evans, C. 8.—Let 6 in block 62, in the Original town-site of Grants Pass Every, James C. — N ½ of NW ½ of section 36, township 35 S, R 6 W of W M

Fallin, W. H., administrator— Lot 7, block 64 in the Original townsite of Grants

Farmer, J. E.—N.5 of SE5, and SW34 NE54, section 30, township 33 S. E. 6 W Farmer, J. E.-Wolf Creek ditch and water right. Geyer, Fred-Wie of Wie of section 12, township 37 8, R 6 W of W M.... 10 18

Giant Powder Co.—Begin at a point 20 chains N and 10% chains E of % corner between sections 19, 20, 29, 30, run S 100 feet, E 50 feet, N 100 feet, W 50 feet, section 26 township 36 S, R 5 W of W M

Gilmore, J. H. Chas.—Begin at intersection of E line of county road with Hol-land creek, thence S parallel with road 200 feet, E 418 feet, N 200 feet, W to beginning, section 9 town-ship 39 S, K 8 W of W M Grants Pass Banking & Trust Co.—Begin 8½ rods E of NW corner of NE) of SE14, section 13, run S 40 rods, E 7.2 rods, N 40 rods, W 7.2 rods in section 13, tp 36 S, R 6 W of W M

tp 26 S, R 6 W of W M

Greene, Geo. W.—NW)4 of
section 14, township 38 S,
R 8 W of W M

Hachale, Fred — N E 14 of
NW14, N34 of NE 14 and
SW14 of NE 14, section 1,
township 38 S, R 8W of W
M, also SE 34 of section 2,
township 38 S, R 8 W
of W M

Holcomb, B, and W.—Lot 9

Holcomb, B. and W.—Lot 9 in block 75 in the Original townsite of Grants Pass. Howell, Mrs. M. E.—E34 of NE34, less 8 acres on W side section 33, township 38 S, R 5 W of W M.

Howell, Joseph — Lots 2, 3, 4, in block 6 in the Rail-road addition to Grants Pass Johnston, W. A.-Lot II in block 52 in the Original townsite of Grants Pass ordan, Emma-Undivided 1-3 third interest in Lots 1 and 3, in block F in Bourne's first addition to

upiter Gold Mining Co.-Sam Sissul ditch an Sam Sissul ditch and water right and Tacoma and Siskiyon Co. ditch and water right, also pipes, giants, and flumes

Long, F .- Lots 1 and 2, sec-

McMains, W. H.—North % of north % of southeast 1-4 of north east 1-4 and north 36 of south 36 of north 36 of south east 1-4 of section 34 of section 9 township 36

outh, range 5 west Willamette meridian. Mabell Mining Co. -Lot 9 in block K in Bourne's first addition to town of Grants

Martin, Evaline - Southwest I-4 of soulitwest 1-4 of section 28, township south, range 6 west of Willamette meridian....

Matthews, E. M.-Lot I in block 4 in the town of Placer . Mee, Frank-Lot 3 in block 94 in the Riverside addition

to Grants Pass Miller, W. H. and R. F. Cook East 16 of south east 1-4 of section 24, township 37 south, range 5 west of Willamette meridian...

Miller and Carson—Els of Wis section 4 and west is of section 10, township 36 south, range 6 west .

3 53 Milton, F. C.-Begin at north west corner of northwest 1-4of section 8, run easterly 900 feet, south westerly 1000 feet, westerly 850 feet, northwesterly 840 feet, see 18, township 34 south, range

Myrick, B.F. south to of north west 1-4, north east 1-4 of northwest 1-4, northwest 1-4 of northeast 1-4, section 24, township \$6 south, range 6 west

Nash, J. T. C. - West 3 of north east 1-4, east 3c of north-west 1-4 and Poor Man's creek, ditch and water right, section 33, township 23 south, range 7 west

11 64 Nipper, Nellie G.—Miller and Co's addition, begin at northeast corner of let 2, run west 50 feet, south 115 feet, east 50 feet, north 115 feet to beginning, in Lot 2 in block 2 of Miller and Co addition to Grants

Nipper, W. R. -- Begin 54 links east of southeast corner of southwest 1-4 northwest ing point, north5, 76 chains, tag point boths, sciams, cast 4.341₃ chains, south 5.76 chains, west 4.343₄ chains, section 18, township 36 south, range 5

8 31 Noble, Chas. H.—West ½ of southeast 1-4 section 3, west ½ of northeast 1-4 west 1/2 of northeast 1/4 also filackboard creek, ditch section 10, all in township 39 south, range

5 West.

Notand, Della-Bourne's first addition, begin 100 feet south of northeast corner, Lot 12, run west parallel with L street 159 feet, south 54 feet, westerly 138 feet, north 50 feet to beginning block K

S 87 Oak Flat Placer Mining Co. Soldier creek ditch and water right, improvements Ogle, J. M.—Hegin northeast corner of southeast 1-4 of northwest 1-4, section 15, run west 50 rods, south 80 rods, east 50 rods, north 80 rods, section 15, township 36 couth range. township 36 south, range 4 58 6 Wort

Olinghouse, Isabelia-Lot 1 in block 8 in the town of Placer

CATARRH

EAM BALM

HAY-FEVER VI

50 CTS.

ELY BROS.

ELY'S CREAM BALM

This Remedy is a Specific, Sure to Give Satisfaction.

CIVES RELIEF AT ONCE.

ELY BROTHERS, BG Warren St., New York.

O. & C. R. R. Co.-North-

O. & C. R. R. Co.—South-west 1-4 of section 35, township 37 south, range

), & C. H. R. - Northeast 1-4

Palethorp, Adelia—East 1/2 of northwest 1-4, east 1/2 of

of southeast 1-4, section 1, township 36 south, range

northwest 1-4, east 36 of southwest 1-4 of section 6,

Parker, H. N. - East % of south 52 of northeast 1-4 of south east 1-4, section 19, town-ship 36 south, range 5

Potter, Eliza-10 feet off west

Ranzau, J. P.—Southeast 1-4 of northwest 4 SW 4 less 20 rods off west side section 17, township 36 south,

Roeber, L. C.—Lots 15, 16, 17 block 44, lots 7 and 8 block 88 in the Original townsite of Grants Pass.

Roeber, Otto-Lot 2, block 48,

Rourke, T. F.-Rum Gulch ditch and water right,

Scare, H. P.—Lots 10 and 11, block 71 in the Original townsite of Grants Pass

Smith, W. C .- Southeast 1-4 Northeast 1-4,

16, township 33 south,

Raifroad addition to Grants Pass. Jomers, S. E.—Lot 1, block 42 in Raifroad addition to Grants Pass.

northeast 1-4, Southwest 1-4 of northeast 1-4, north east 1-4 of southeast 1-4 section 18, township 27

south, range 6 west.

Staver, A. J.—Southeast 1-4 of northeast 1-4, section 36, tp 34 south, r 6 west

Strong, W. and J. Southeast 1-4 of Northeast 1-4.

Taylor, Minnie-Lots 7 and 8, block 6 in the Railroad

Taylor, Geo. J. —Lots 1 and 2, in block 9, Miller and Co's addition to Grants

Pass,
Taylor and Crow-Chieftain
crosk ditch and water
right, arastze, etc
Thomason, J. W.—Pips and
giant atmine above Brown-

Thompson, J. R. C.—Lot 11 in block 29 in the Origi-nal townsite of Grants

Tucker, J. S .- Soldier creek

ditch and water right, pipes, giants, etc

Turner, Wm. -Joe Hiatt ditch and water right from Swede creek

Uhlig, Oscar-Lots 6 and 7 in

Grants Pass

S west

west .

block lettered C in Bourne's first addition to

Grants Pass, also all of block lettered H in Lin-coln Park addition to

Vesteb, Marion-Galice creek

Wetherill, Alex— Begin in 09 chains south and 10.66

ditch and water right, lipes, giants, etc.

chains west from 1-4 corner

on east line section 1, ron north 40 chains, west 40 chains, south 40 chains, east 40 chains, section 1, township 40 south, range

Wilcox, J. D.-Stratton creek

Wilson, A.—Lot 3, section 29, township 33 south, range 5

Warnack, Lovi-East to of

Woodworth, Susan-Southeast

Vellow Hern Mining Co.— Southwest 1-4 of south-west 1-4 section 30, town-

I-4 of section 4, township 35 south, range 6 west.

ship 36 south, range 6 West

Sheriff and Tax Collector for Jose-

A Timely Suggestion.

This is the season of the year when

lain's Cough Remody. It is certain

to be needed before the winters is

over, and results are much more

prompt and satisfactory when it is kept

at hand and given as soon as the cold

is contracted and before it has become

settled in the system. There is no

danger in giving it to children, for it,

contains no harmful substance. It is

pleasant to take-both adults and

children like it. It always cures.

19 For sale by all druggists.

northeast 1-4 of section 24, township 37 south, range

ditch and water right, mining machinery

Pass

1-4 of Northeast 1-4, northeast 1-4 of southeast 1-4, and west ½ of south-east 1-4, setcton 3, town-ship 41 south, range 8

addition to Grants Pass

28.32

51 54

11 32

2.64

pipes, etc ...

range 6 west. Thomas Smith-Lot 1, block 6,

Stauffer, Isaac-East

Original townsite Grants Pass

range 6 west.

17 19

6.94

10 38

26:48

3 78 Reynolds, Horace Est.—South
56 of southeast 1-4 less
railroad right of way, section 20, township 33 south,
17 19 range 5 west.

side of lot 2 and 3 in block 2, Railroad addition to the town of Grants Pass

west.

west 1-4 of northwest 1-4 section 27, township E3 south, range 7 west

Revolution Imminent. A sure sign of approaching revolt nervousness, sleeplessness, or stomach upsets. Electric Bitters will quickly dismember the troublesome causes. In n ver fails to tone the stomach, regulat: the Kidneys and Bowels sitmulate the Liver, and clarify the blood. Run down systems benefit particularly and all the usual attending aches vanish under its searching and thorough effectiveness. Electric Bitters is only 50c, and this is returned if it don't give perfect satisfaction, Guaranteed by National Drug Store and Grants Pass Pharmacy.

DIRECTORY

JOSEPHINE COUNTY OFFICERS. It cleanses, soothes, heals, and protects the diseased membrane. It cures Catarrh and J. O. Booth
John Wells
C. F. Lovelace
R. L. Bartlett
T. P. Judson
Geo. W. Lewis
Ernest Lister
J. T. Taylor
incoln Says--diseased membrane, it cures ostarra and drives away a Cobi in the Head quieckly. Restores the Senses of Taste and Smell. Easy to use. Contains no injurious drags. Applied into the metrils and absorbed. Large Size, 50 cents at Druggista or by mail; Trial Size, 10 cents by mail; Sheriif.
Deputy Sheriif.
Treasurer
School Supt.
Assessor. H. C. Perkins W. F. Kremer

CITY OFFICERS. Mayor J. F. Bashor
Auditor and Police Judge J. J. Jennings
Treasurer. Col. W. Johnson
City Attorney M. M. Bummell
Marshal John Lockhardt
Street Supt. Henry Knutsen
4 89
L. Calvert J. A. Benkoof, Will C. J. L. Calvert, J. A. Rehkopf, Will C. Smith, Herbert Smith, H. C. Perkins, FRATERNAL SOCIETIES.

2 27 Grants Pass Lodge A. F. & A. M., No. 84, regular communication first and third Saturdays. Visiting brothers cordially invited.

A. J. Pike, Sec y. Hious W. M.

10 38 Royal Arch Masons - Reames Chapter No. 28 meets second and fourth Wednesday Masonic hall. H. C. Bonzien, J. E. Peranson, Secy. H. P. Eastern Star-Josephine Chapter, No. 2: meets first and third Wedne-day eventugs of each month in Maconic halt. Mas T. B. CORNELL, W. M. Mas H. ZOLLER, Sec'y.

1 39
1. O. O. F., Golden Rule Lodge No. 78, nicels every Saturday night at L. O. O. F. hall.
T. Y. Dean, Secy.
Visiting brothers invited.

Paran Encampment I. O. O. F. No. illects second and fourth Thursday at I. O. O. F. hall, Fare Schmitt, T. Y. Dess, Sec'y. C. P. Robekahs Etna Rebekah, No. 40, meets second and fourth Monday, I. O. O. F. hall, E. Robekahs, Secy. M. Jengre Dayls, Secy. hall, Kiere Davis, Secy.

United Artisans—Grants Pass Assembly No. 49, meets alternate Tuesdays in A.O. U. W. hall. Mas. K. A. Garretta, Fard Master, Master Artisan, Seev. 1 95 Woodmen of the World-Rogue River
Camp No. 55, meets second and fourth
Fridays at Woodman Hall.
F. R. Conos, C. C.

18 88 C. E. Mayare, Clerk.

Women of Woodcraft—Azalea Circle, No. 182, meets first and third Mondays at Woodmen hall.

Gen Patrick, G. N. W. E. Dran, Clerk.

Modern Woodmen of America—Grants Pass Camp No. 8607 meets 2nd and 4th Wednes-day Evenings at Woodmen half at 7.30. — Ike M. Davis, V. C. W. T. Goulder, Clerk.

Foresters of America—Court Josephine No. 28, meets each. Wednesday except the first, at A. O. U. W. hall. G. N. Boltr, F. S. J. P. Halle, C. R.

losephine Lodge, No. 112, A. O. U. W.— meets in A. O. U. W. hall, Dixon build-ing every Monday evening. F. W. Husoperri, M. W. B. A. STANARD, Recorder.

Hawthorne Lodge, No. 21, D. of H., A. O. U. W. meets every alternate Tuesday evening in A. O. U. W. hall, Dixon building, Mas. A. MCLARIN, C. of H. Mas. Lydia Dras, Recorder. Knights of the Maccapers—Grants Par-Pent, No. 13 meets first and third Toursdays at Wesdmen hall, Wm. Alfred, R. P. Christiau, L. Sord Keeper. Commander

Ladics of the Macrabees Grants Pass, hive No 18 hours regular "feviews" less and third Transdays at A. O. U. W. hail Visiting sisters cordially invited. Jennie Chenhire, Mary Simmons, Lady Commander, fiecord Keeper.

2 22 Knights of Pythias - thermopylae No. meets each Tuesday night 7:30 W. W. Hall.
3 78 Tos Williams, L. of R. and S.

Orand Army of the Republic—Gen. Logar Post No. 39, meets first Wednesday a A. O. U. W. hall. G. S. Evass, J. E. Perkisson, Adjt. Com

Woman's Helief Corps: General Legan No. 25, meets 2d and Mb. Saturdays at 2 p. 40 at A. O. U. W. hall. Mrs. Kose Weidman, Pres. Mrs. T. B. Carnell, Secy. American Order of Steam Engineers, Oregon Council No. 1, meets first and third Saturdays, at A. O. U. W. hall. WM. H. KENSEY, DESS. F. MYRICK, Chief Engineer Corresponding Engineer.

Order of Pendo - White Rock Council No too, meets in Woodmen Hall Saturday nights, C. E. Mayne, Secretary, J. L. Henrisu, Counselor.


United Brotherhood of Carpenters and Joiners of America Union No. 11 is each month at A. O. U. W. Had-meets second and fourth Fridays of A. J. Pikk, Pres. D. A. Firrograms, Sec'y.

Rojal Neighbors of America Edith C Stipe Camp No. 2006, meets 1st and 3rd Fridays at A. U. W. hati M. Jennie Davis, Oracle, Henriatta Zoller, Recorder.

LADIES, ATTENTION!

Original and only genuine Fursion Tassy Warras for Accept no substitute.

Blue Print Paper by the yard or roll at the Courier office.



MUNN & CO. SETTINGENE

MRS. L. S. ADAMS.

"Wine of Cardol is indeed a blessing to tired women. Having suffered for seven years with weakness and bearreven years with weakness and bearing-down pains, and having tried sevcral doctors and different remedies
with no success, your Wine of Cardui
was the only thing which helped me,
and eventually cured me it segmed to
huild up the weak parts, strengthen
the system and correct irregularities."

You can care yourself at home with this great women's remody, Wine of Cardin. Wine of Cardui has cured thousands of cases which doctors have failed to benefit. Why not begin to get well today? All any stomach, liver or bowel disor-der Thedford's Black-Draught


DR. JOHDAN & CO., 1081 Market St., S. F.

try REXICONA

THE REXICONA CO. LADY AGENTS WANTED San Jose, Cal. ***

PISO'S CURE FOR N Best Cough Syrup. Tastes Good, Use in time. Sold by druggists. CONSUMPTION

Austin's Report Cards for school se for sale at the Courier office-75c er hundred.



Of Galveston, Texas.

By "tired women" Mrs. Adams means nervous women who have disordered menses, falling of the would, evarian troubles or any of



The Modern Remedy for Wome

Rexicos a has Cured some of the worst cases of OVARIAN AND UTERINE DISORDERS We guarantee a Leucorrhoea



WINEGRANDUI



ium Duiley, deceased.
JNO M RUMMELL, Attorney



C.GOTZIAN & CO. MANUFACTURERS.



"The CHICAGO" Typewriter \$35

ST. PAUL.

The Chicago Typewriter Co. 512-514 Market St.

San Francisco

\$15, \$20

FRANKLIN Standard TYPEWRITER

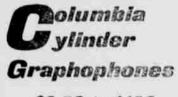


Visible Writing, Simple Mechanism, Speed, Excellent Manifolding Permanent True Alignment and Durability at a Pair Price.

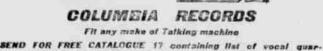
A Strictly High-Class Machine Sold for \$75.00 CUTTER-TOWER CO.

E. F. Bumpus, Manager, - Los Angeles, California 200-210 Wilson Block cor, Spring and First Street,

> The Graphophone repreduces all kinds of music Not necessary to learn to play any instrument DISC OPHONE



\$3.50 to \$100



tettes, trios, duets, sales, and selections for hand erchestra, cornet, piccolo, etc.

Seven Inch 50 cents each, \$5 a dozen Ten Inch \$1 each, \$10 a dozen CYLINDERS BLACK SUPER-MARDENED COLUMBIA MOULDED RECORDS

Brand new process. Much more turable than any other cylinder Columbia Phonograph Co.

25 CENTS EACH, \$3 A DOZEN

125 Geary Street, SAN FRANCISCO, CAL

For Sale in Grants Pass by W. A. Paddock.

Grove's Tasteless Chill Tonic has stood the test 25 years. Average Annual Sales over One and a Half Million

bottles. Does this record of merit appeal to you? No Cure, No Pay. 50c.

Enclosed with every bottle is a Ten Cent package of Grove's Black Root Liver Fills.

es of deceased, and all heirs and

Attest: R. L. BARTLETT, Clerk.

NOTICE OF FINAL SETTLE-

MENT.

Notice is hereby given that the usersigned, administrator of the Estat

of William Dailey, deceased, has file in the County court of Josephin bounty, State of Oregon, his fin

Administrator of the Estate of Wil

ED DAILEY.

ecount as such administrator of

devisees of deceased, and all herrs and devisees unknown, if any there be. GREETING:

IN THE NAME OF THE STATE OF OREGON. You are hereby cited and required to appear in the county court of the State of Oregon, for the county of Josephine, at the court room thereof, at Grants Pass in the county of Josephine on Friday the 11th day of December, 1903, at 10 o'clock, in the foreneon of that day, then and there to show cause, if any o'clock, in the forenoen of that day, then and there to show cause, if any there be, why an order should not be made for the sale of the westerly one-half of Lots I and 2 in Block E of Bourae's First Addition to the city of Grants Pass in Josephine county, Oregon, and particularly described and bounded as contained in the peti-tion for the sale thereof, as prayed for in the Administrator's petition therefor.

BIDS WANTED FOR SCHOOL

BONDS.

J. T. TAYLOR. Treasurer of Josephine County,

NOTICE FOR PUBLICATION.

Witness, t'e HON, J. O. BOOTH, Judge of the county court of the state of Oregon for the county of Josephine with the scal of said court afficed this 4th day of November A. D. 1902. Timber Land, Act June 3, 1878, United States Land Office, Roseburg, Oregon, Nov. 28, 1903. Notice is hereby given that in compli-Ance with the provisions of the act of Congress of June 3, 1878, entitled "An uct for the sale of timber lands in the States of California, Oregon, Nevada, and Washington Territory," as extended to all the Public Land States by act of Angust 4, 1892

Estate, and that Weinesday, the 2 day of December, 1905, at the low of 2 o'clock p. m. has been fixed by said court as the time for hearing o objections to said report, and the settlement thereof. South, range No. 44 W., W. M., and will offer proof to show that the land sough is more valuable for its timber or stone than for agricultural purposes, and to establish his claim to said land before the southwest corner o. section 36, township 40 south of range 8 west, Williamette Meridian, hears the claim to respect to the first theore south 17 min. west 1300 feet; thence south 17 min. west 1500 feet to corner number 2; thence south 89 deg. 49 min., cast 500 feet to corner number 2; thence south 18 min., cast 500 feet to corner number 3; thence north 17 min. and

ly the above-described lands are requested to file their ciaims in this office on or quefore said 6th day of February, 1994.

J. T. Empons, Register.

CONTEST NOTICE.

Department of the Interior, United States Land Office, Rosenure, Oregon, Nov. 39, 1903. A sufficient contest affidavit having sen filed in this office by John M. ades, contestant, against homestead atry No. 10,361, made December 12, 900, for El₂ NWl₄, NEl₄ SWl₄ Section 0, Town-trip 33 South, Range 6 West y Charles A. Hill, contestee, in which is alleged that Charles A. Hill ha-bandoned said land for more than six bandoned said land for more than six months hast past, said parties are hereby intitiled to appear, respond and offer evidence concluders and allegation at 10 officiors a.m. on February 13, 1904, before R. L. Bartlett, County Clerk straits Pass, Oregon, and that final hearing will be held at 10 octock a.m., on February 23, 1904, before the Register and Receiver at the United States (er and Receiver at the United States Land Office in Roseburg, Oregon. The said contestant having, in a proper affidavit, filed November 30, 1903, et forth facts which show that after do

diligence personal service of this notice can not be made, it is hereby ordered and directed that such notice be given by due and proper publication.

J. H. BOOTH, Receiver. BRIGHT'S DISEASE

Guaranteed to equal any stoom and stoom and stoom of the sas paid by a party of business men for a specific for Bright's Disease and Dia-netes, hitherto incurable diseases.

> regressing favorably.
>
> There being the thirteen percent of attores, the parties were successful and losed the connection. The pro-ming-

KIDNEY and Backache

Don't become discouraged. There is a tire for you if necessary write Dr. Fenner or has apply a life time curing just such re for you of necessary write fir, Fenner claims has an at a life time curing just such acres.

ST. VITUS'DANCE Sure Care, Circular, Dr. or sale by W. F. Kremer and H. A. Rotermund

Photo Supplies at the Courier of-

To Cure a Cold in a Day. Take Laraiive Bromo Quinne Tablets il draggiets refund the money if it fails cure E. W. Grove's signature is on

THE "MILWAUKEE"

A familiar name for the Chicago, Milsukee & St. Paul Railway, known al ver the Union as the Great Railway anning the "Proneer Limited" trainvery day and night between St. Paul and Chicago, and Omaha and Chicago, The only perfect trains in the world nderstand: Connections are made with All Transcontinental Lines, assuring to passengers the best service known

For rates, pamphleis or other information, address, W. Caszy, C. J. Enov.

C. J. Endy. Trav. Pass. Agt. SEATTLE, WASH. General Agent, PORTLAND, Or.

APPLICATION FOR PATENT

In The United States Land Office at

BIDS WANTED FOR SCHOOL
BONDS.

Sealed bids will be received by the undersigned up to four o'clock p. m. of December 15th, 1903, for the sale of \$10,000 of bonds of School District Number 7 of Josephine County, Oregon. Purpose of issue to pay for brick school building. Rate of interest five per cent payable semi-annually, May 1, and November 1. Bonds dated November 1, 1903, and due November 1, 1923, directors reserving the right to pay at any time after 10 years from date. Principal and interest payable at the office of the county treasurer at grants Pass, Oregon, or in New York of the yer agreement with purchaser. Total bon led indebitedness including this assue \$20,000; assessed valuation 1902, \$450,000, present assessment \$600,000; actual valuation \$1,500,000. Number of scholars in district 1037. Bonds authorized by a vote of the qualified electors of said district at an election held September 28, 1903, and approved by Hon. W. C. Hale, attorney. Issued under authority seed, attorney. Issued in the constitution of district about 4500.

A deposit of five per cent of the bouds must accompany each bid before it will be considered, said amount to apply as part of purchase price and the seed of the state of Cre

de rejected.

The right reserved to reject any and identical with the southwest corner, section 36, township 40, south of range 8 west, Willamette Meridian; thence south 17 min., west 1500 feet to corner number 2; thence south 89 deg. 49 min., east 600 feet to corner number 2; thence north 17 min., east 1500 feet to corner number 4; thence north 89 deg. 49 min., west 600 feet to corner number 1, to the place of be-

Pine. Beginning at corner number 1: Whence the southwest corner of sec-tion 36, township 40, south of range 8 west, Willametre Meridian, bears

of lo all the Public Land States by act of August 4, 1892.

MARTIN O SWEET of Jackson county State of Oregon, and a resident of the town of Gold Hill, of said state, has this day filed in this office the sworn statement No 5836, for the purchase of the St. NWt. Nt. SW. 1500 feet to corner number 2; thence south 17 min. east 1500 feet to corner number 3; thence north 17 min. east 1500 feet to corner number 4; thence office his sworn statement No 5836, for the purchase of the St. NWt. Nt. SW. 1500 feet to corner number 4; thence of the purchase of the St. NWt. Nt. SW. 1500 feet to corner number 4; thence of beginning.

But the Public Land States by act west, Willametre Meridian, bears outlines to corner number 8; thence south 17 min. east 1500 feet to corner number 1; thence south 89 deg. 49 min., east 600 feet to corner number 1; thence south 89 deg. 49 min., east 600 feet to corner number 1; thence south 89 deg. 49 min., east 600 feet to corner number 2; thence south 17 min. east 1500 feet to corner number 1; thence south 89 deg. 49 min., east 600 feet to corner number 2; thence south 18 deg. 49 min., east 600 feet to corner number 1; thence south 89 deg. 49 min., east 600 feet to corner number 1; thence south 89 deg. 49 min., east 600 feet to corner number 1; thence south 89 deg. 49 min., east 600 feet to corner number 1; thence south 89 deg. 49 min., east 600 feet to corner number 1; thence south 89 deg. 49 min., east 600 feet to corner number 1; thence south 89 deg. 49 min., east 600 feet to corner number 1; thence south 89 deg. 49 min., east 600 feet to corner number 1; thence south 89 deg. 49 min., east 600 feet to corner number 2; thence south 89 deg. 49 min., east 600 feet to corner number 2; thence south 89 deg. 49 min., east 600 feet to corner number 2; thence south 89 deg. 49 min., east 600 feet to corner number 2; thence south 89 deg. 49 min., east 600 feet to corner number 2; thence south 89 deg. 49 min., east 600 feet to corner number 2; thence south 89 deg. 49 min., east 600 feet to corner number

ay of February, 1809. Its deg. 18 min., continesce:
George McCiellan, Fred McCiellan, Milian Conliders, John E. Nye, ail of Gold Hill, Oregon, one claiming adverse to corner number 1; there north 89 deg. 49 min., west 600 feet to corner number 1, the place of beauting.

beginning at corner number 1, whence the southwest corner of section 30, township 40, south of range 8 west, Williamette Meridian, bears north 89 deg. 49 min., west 1800 feet to corner number 2; thence south 57 min. west 1800 feet deg. 49 min. cast 600 feet to corner number 2; deg 40 min., east 600 feet to corner number 3; thence north 17 min., east 1500 feet to corner number 4; thence

Beginning at corner number 1,

north 80 deg. 40 min., west 600 feet to corner number 1, the piace of beginning. • Oak. Beginning at corner number L

Poplar. whence the southwest corner of secwhence the southwest corner of sec-tion 36, township 40, south of range 8 west, Willamette Meridian, bears sorth 89 deg. 49 min., west 3600 feet; thence south 17 min., west 1500 feet to corner number 2; thence south 89 deg. 49 min., east 600 feet to corner number 3; thence north 1; min., cast 1500 feet to corner number 4; thence north 89 deg. 49 min., west 600 feet

north 89 deg. 49 min., west 600 feet to corner number 1, the place of be-

Chestnut. Beginning at corner number I, whence the southwest corner of sec-tion 30, township 40, south of range 8 west, Willamotte Meridian, bears They commenced the serious investi, tion 36, township 40, south of range gation of the specific Nov. 15, 1900. S west, Willamotte Meridian, bears they interdeved scores of the cared and tried it out on its merits by putting over three dozen cases in the treatment and watching them. They also got physicians to name chronic, incorable cases, out administered it with the physicians or judges. Up to Aug. 25, 87 per cent of the test cases were either well of or grossing favorable.

beginning. Laurel.

Beginning at corner number 1, whence the southwest corner of section 36, township 45, courts of range 8 with initial reports of the lest cases were collished and all) is mailed free on optication. Address John J. Ferror omparsy, 420 Montgomery 54, San Francisco, Cal.

DR. FENNER'S

VIDALLY

Whence the southwest corner of section 36, township 45, courts of range 8 west. Williametric Meridian, bears outs 17 min., cast 1500 feet; thence south 17 min., cast 1500 feet to corner number 2; thence south 80 deg 49 min. east 1500 feet to corner number 4; thence north 80 deg 40 min. west 1500 feet to corner number 1, the place of beginning. The total net area of each of the The total net area of each of the said lode mining claims is as follows:

Spruce, 20,661 acres.

Pine, 20,661 acres. Fir, 20,661 acres.

Cenar, 20,661 acres. Oak, 20.601 acres. Poplar, 20.661 acres. Chestnut inclusive of conflict area with "Marion" lode mining claim, survey number 522, 20,661 acres. Laurel exclusive of area with Marion" and "Lyttle" lode mining

aims, survey number 522, 17.958

"Eight months in bed, heavy backache, pain and soreness across kidneys, also rhead and soreness across kidneys, also rhead and soreness across kidneys and restained. Dr. Fondar's Kidney and Backache Cure cuted me coundylorly. H. WATERS, Handet, N.Y. Drogrists, Sec. 21. Ask for Cook Book—Free. Spruce, in volume 13, page 401. Pine, in votome 13, page 402.

Pine, in volume 13, page 403.
Fir, in volume 13, page 403.
Cedar, in volume 13, page 404.
Oak, in volume 13, page 405.
Popiar, in volume 13, page 405.
Chestnut, in volume 13, page 405.
Laurei in volume 13, page 405. The neighboring or adjoining claims are sections 30, townsul; 40, south of range 8 w st. William the it falls Meridian, on the north and adjoining the "Sprace", "Pine," Fir "Cedar," "Oak," and "Pople and the "Marion" lode mining clasurvey number 522, on the south of the "Chestnut," and the "Marion" and "Lyttle" lode mining claims. and listing lone mining character, and in conflict with the "Laurel," all of which conflicting area and, the said "Lyttle Lone Mining Chains" are

owned by and in possession of the said "The Waldo Smelting and Mining Company. Any and all persons claiming adversely the mining ground, viens, lodes, premises or any portion thereing to passengers the best service known Luxurious coaches, electric lights, steam Luxurious coaches, electric lights, steam line.

See that your ticket reads via "The Milwankee" when going to any point in the United States or Canada. All tick et agents sell them.

For rates, pamphleis or other information, address.

J. W. Cassy.

C. J. From

of said statute. J. T. BRIDGES. Reigster United States Land Office-Roseburg, Oregon.