## 

lot A.

BLOCK 6, lat 5 ice, \$42.0 lot 15

56. BLOCK 13. 30; lot 2, Maria lot 8,

11; lot 21, Tot.31

THOS. C. DEVLIN. Inditor of the City of Portla reges, November 21, 1904.

MENT FOR IMPROVEMENT OF

### SAVIER STREET.

Notice is h

BLOCK N. lot

DEVLIN

TOR IMPROVEMENT OF FAST

ine of and pe ate.

MENT FOR IMPROVEMENT FRANKLIN STREET.

.47: of H

rallel therewit of and pa

19, 1904.

SEMENT FOR SEWER IN THIRD STREET. why given that the Council o

\$37.45. 1, went T5 tee, \$37.65;

. \$44.00: lot 9. J. F. Mollie Masson, \$44.00 Eres. \$44.00: lot 4. J. 148,55; lot 3. Annie

and the state of t

H. D. Les. Y. Kendy lot 18, Augusta Augusta feet of lot the 190 feet BLOCK t 1. H. D

iot 15, H. Dustari lot 16, H. Dustari lot 16, H. Dustari

Portland, Oregon, November 19, 1904.

cessid assessment has cket of City Liens, and is at the office of the City

City of Pot mr 19, 1904

ANERT YOR IMPROVEMENT MINTH WIRET.

ereby given that the Cou the Clity of Portland, Oregon, at a meeting held on the 18th day of Norember, 1906, declared the assessment by ordinance No. 14,200, for the improvement of Ninth atreet, from the sort line of Olisan street to the south line of Horn street, in the manner provided by ordinance No. 14,146, upon each lot, part of lot and par-cel of land, which are specially and peculiarly benefited, to be as follows, the

pon each los, which are specially be as follows, vis: DDITION to the City of Portland-DDITION to the City of Portland, a lot 2 Adolph Burckhandt, 544.62 hot 2 Adolph Burckhandt, 544.62 BLOCK

son. 344.62. Total. 5307.72. A statement of aforemaid assessment has en entered in the Docket of City Liens, and now due and payable at the office of the ty Treasurer, in lawful money of the United lates, and if not paid within 30 days from a date of this notice, such proceedings will

THOS. C. DEVLIN. or of the City of Por m. November 19, 1904.

SESSMENT FOR INPROVEMENT OF THE

EAST HALF OF SIXTEENTH STREET.

otice is hereby given that the Council City of Fortland, Oregon, at a meeting be the 18th day of November, 1906, declar

statem

the City of Part

# BAN STREET.

14.800

ADDITION to the City of Portland \$110.67.


of st of a 47.72 A

Express daily.

Astoria Express.

Leaves.

SOUTH





UNION DEPOT. Leaves CHICAGO-PORTLAND BPECIAL for the East via Hunt Ington. SPOKANE FLYER. For Hastern Washing-ton, Watta Walla, Low-iston, Coeur d'Alene Daily, und Great Northern soints.

ATLANTIO EXPRESS For the East via Hunt Ingten. Columbia River Division 7:15 a.

FOR ASTORIA and way 5:00 p.m. points, connecting with Daily. sime for liwaco and ex. Sunday North Beach, str. Has Saturday aslo, Ash at dock. 10:00 p.m. Tamhili River Souts.

FUR DAYTON, Oregon City and Yamhili Eiver points, strs. Ruth and Dodge, Ash st. duck, (Water permitting.) Bnake River, Routs.

FOR LEWISTON. Ids., 5:40 s. m. and way points from Daily. Biparis, Wash, shurt, ex. Sat. TICKET OFFICE. Third and Was phone Main TIL

**Russell and Rogers Line** BETWEEN **PORTLAND and SAN FRANCISCO** WEEKLY SAILINGS

STRANCERS

F. A. KILBURN and AURELIA ALTERNATING TILEUT

os Hay, Friday, Novemb BELIA, for San Franci day, December 3. AURI

TANGAT AND PASSENGY CHARLES & STRELSHITZ, Main 2950. Oak-Stre "el. Main 2960.



19. A Insworth National Bank, 200, and Hank, 446.76; undivided 66-160 lot 19. Portland Trust Company of Oregon, 532,65; undivided 64-160 lot 21. Ainsworth National Bank, 644.66; undivided 64-160 lot 22. Ainsworth National Bank, 554.62; undivided 66-160 lot 23. Portland Trust Company of Oregon, 531,61; undivided 64-160 lot 22. Portland Trust Company of Oregon, 531,61; undivided 64-160 lot 22. Portland Trust Company of Oregon, 531,62; undivided 64-160 lot 22. Portland Trust Company of Oregon, 535,65; undivided 64-160 lot 29. Portland Trust Company of Oregon, 535,65; undivided 64-160 lot 29. Portland Trust Company of Oregon, 535,65; undivided 64-160 lot 29. Portland Trust Company of Oregon, 535,65; undivided 64-160 lot 29. Portland Trust Company of Oregon, 555,65; undivided 64-160 lot 29. Portland Trust Company of Oregon, 555,55; undivided 64-160 lot 29. Portland Trust Company of Oregon, 555,55; undivided 64-160 lot 29. Portland Trust Company of Oregon, 555,55; undivided 64-160 lot 29. Portland Trust Company of Oregon, 555,55; undivided 64-160 lot 29. Portland Trust Company of Oregon, 555,55; undivided 64-160 lot 29. Portland Trust Company of Oregon, 555,55; undivided 64-160 lot 29. Portland Trust Company of Oregon, 555,55; undivided 64-160 lot 29. Portland Trust Company of Oregon, 555,55; undivided 64-160 lot 29. Portland Trust Company of Oregon, 555,55; undivided 64-160 lot 29. Portland Trust Company of Oregon, 555,55; undivided 64-160 lot 29. Portland Trust Company of Oregon, 555,55; undivided 64-160 lot 29. Portland Trust Company of Oregon, 555,55; undivided 64-160 lot 29. Portland Trust Company of Oregon, 555,56; undivided 64-160 lot 29. Portland Trust Company of Oregon, 555,56; undivided 64-160 lot 29. Portland Trust Company of Oregon, 555,56; undivided 64-160 lot 29. Portland Trust Company of Oregon, 555,56; undivided 64-160 lot 29. Portland Trust Company of Oregon, 555,56; undivided 64-160 lot 29. Portland Trust Company of Oregon, 555,56; undivided 64-160 lot 29. Portland Trust Company of Oregon, 555,56

<section-header><text><text><text><text><text><text><text>

after the first publication of this

notice. THOS. C. DEVLIN, Auditor of the City of Portland. Portland, Oregon, November 19, 1904.

ASSESSMENT FOR IMPROVEMENT OF THE BOUTH HALF OF TAYLOR STREET.

ARTERNET FOR INFROVEMENT OF GLI-BOUTH HALF OF TAYLOR STREET. Notice is hereby given that the Council of the City of Portland, Oregon, at a meeting hald on the 10th day of November, 1904, decimed the assessment by ordinance No. 14,296, for the improvement of the south half of Taylor street, from the east curb line of Sixtbeeth street to a line 100 feet east of the sast line of Sixteenth street, in the manner provided by ordinance No. 14,160, upon each lot, part of lot and parcel of kind, which are apecially and peculiarly benefited, to be as follows, vis: PORTLAND-BLOCK 319, lot 8, H. R. Kin-cald, \$50.25. A statement of aforeoaid assessment has been entered in the Docket of City Liens, and is now due and payable at the office of the City Treasurer, in lawful money of the United States, and if not paid within 30 days from the date of this notice, such proceedings will be taken for the collection of the same as are provided by the charter of the City of Portland. The above assessment will bear laterent in ageide. THOS. C. DEVLIN Auditr of the City of Portland. Portland, Oregon, November 19, 1904.

Notice is hereby given that the Council of the City of Pertiand. Oregon, at a meeting held on the 16th day of November, 1004, declared the assessment by ordinance No. 14.211, for the construction of a aswer in Third street, from 18 feet south of the morth line of Meade street to the sewer in Marquam gulch. In the manner provided by ordinance No. 14.172, upon each lot, part of lot and parcel of land, which are specially and peculiarly benefited, to be an follows, via: CARUTHERS: ADDITION TO CARUTHERS' ADDITION to the City of Portland-BLOCK 64, lot 8, Anna E. Woltring, 58.65; lot 7, Anna E. Woltring, 59.65; east 4 feet of worst 100 feet of lot 6, Anna E. Woltring, 58.65; lot 7, Anna E. Woltring, 59.65; east 4 feet of worst 100 feet of lot 6, Anna E. Woltring, 59.65; lot 7, Anna E. Woltring, 59.65; east 4 feet of worst 100 feet of lot 6, Anna E. Woltring, 50.65; lot 8, Oregon Bailway A Novigation Company, 525.06; lot 8, Oregon Bailway A Novigation Company, 525.06; lot 8, Oregon Bailway A Novigation Company, 525.06; lot 6, Oregon Bailway A Novigation Company, 525.06; lot 9, Oregon Bailway A Novigation Company, 525.06; lot 1, Jennia Hugh Lee, 521.30; west 15 feet of lot 1, Jennia Hugh Lee, 521.30; wat 15 feet of lot 1, Jennia Hugh Lee, 521.30; and Elsie B. Weight, 53.50. Total, 5176.50. A statement of horesaid assessment is a be now due and payable at the office of the Giup Treasner, in lawfin money of the United State of this notice, such proceedings will be taken for the collection of the same as for provided by the charter of the City of Fortland. The above assessment will bear interest for for atter the first publication of the same stree the first publication of the same as fore the City of Portland. The above assessment will bear interest for fortland. Oregon November 19, 1904.

<text><text><text><text><text><text><text><text><text><text><text><text> Pertiand, Oregon, November 19, 1904. ASTERNIENT FOR INFROVEMENT OF ZAST TWENTY-SECOND STREET. Notice is hereby given that the Council of the first of Pertiand, Oregon, at a meeting held on the 18th day of November, 1904, declared the assessment by ordinance No. 14.007, upon each north incovernet line of Dunn's addition to the most line of Kast Huresly-second street, from the nerth line of Dunn's addition to the most line of Kast Huresly second street, from the nerth line of Dunn's addition to the most line of Kast Huresly second street, from the nerth line of Dunn's addition to the most line of Kast Huresly second street, from the nerth line of Dunn's addition to the most line of Kast Huresly second street, from the nerth line of Dunn's addition to the most line of Kast Huresly second street, for the Mark and parcel of land, which are provided by ordinance No. 14.007, upon each hot, pert of lot and parcel of land. which are proved the second street of land. The second street, the second street of lots and parcel of land. Which are proved by addition to Reast Portland.-BLOCK 7. I to 10. Mary E. Jones, S105.002, lot 6. Mary E Joues, 542.78; lot 2. Silas Jones, 100.176; lot 1. Rine R. and John Gates, EBS.11, lot 2. Schnen, Salit B. ELOCK 9. west 14.2 foret to 7. Atlas Milling Company, FILSS, west 14.2 foret in 4. Arlas Milling Company, BLAST, BLOCK 10. Ed 8. Elbert W. Ocears, BlAST, BLOCK 10. Ed 8. Elbert W. Ocears, BlAST, lot 4. Rine K. and Jones, Sill 60; lot 7. Ribert W. Cooper, SILSS; west 14.2 foret in 5. Faul Ernest Jones, Sill 60; lot 7. Ribert W. Cooper, SILSS; west 14.3 for 4. All Mile Morris Cordray, BlASC, west 14.5 foret in 5. Faul Ernest Jones, Sill 60; lot 7. I hot 6. John F. Cordray, BlASC, west 14.5 foret in the Allene Morris Cordray, Sill 60; lot 7. Association Cordray, Sill 60; west 14.5 foret, 1. hot 6. John F. Cordray, BlASC, west 14.5 foret, 1. hot 6. John F. Cordray, BlASC, west 14.5 foret, 1. hot 6. John F. Cordray, Sill 60; lot 7. Association Cor

-----

TWENTY-EIGHTH STREET.


TWENTI-FIGHTH STREET. Notice is hereby given that the Council of the City of Portland, Oregon, at a meeting heid on the 16th day of November, 1804, db-clared the assessment by ordinances No. 14.305, for the improvement of East Twenty-eighth street, from the south line of Belmont street to the north line of Hawthorne avelue. In the manner provided by ordinance No. 13.948, upon each lot, part of lot and parcel of land, which are apecially and peculiarly benefited, to be a follower who:

<text>

provided by the charter of the City of Portland. The above assessment will bear interest 10 days after the first publication of this notice. THOS C DEVLIN otice. THOS. C. DEVLIN, Auditor of the City of Portland. Portland, Oregon, November 19, 1904. <text><section-header><section-header><section-header><section-header> ASSESSMENT FOR IMPROVEMENT OF


ASSESSMENT FOR SEWER IN PETTYOROVE

<text><text><text><text><text> ALL TRAINS VIA



a T

A Carl Long



12.50, 3:55, 3:25, 3:20, 4:25, 3:57, 10:10 a. B.
Balty (accept Rundar), 5:30

TIME CARD of TRAINS

PORTLAND