WEDNESDAY, AUGUST 15, 1006.

THE MORNING ASTORIAN, ASTORIA, OREGON.

CITY NOTICES.	CITY NOTICES.	CITY NOTICES.	CITY NOTICES.	LEGAL NOTICES.	
NOTICE.	North line and 134 ft. above the base of grades at the South line, at the inter-			NOTICE TO TAX PAYERS.	1¢ A Dlat

the Common Council of the City of street at 99 ft, above the base of grade between the East line of Ninth and the Astoria has declared its determination at the North line and 102 feet above the west line of Tenth streets, straightenfollowing:

base of grades. even slope.

of Astoria.

Astoria, Oregon. August 6th, 1906.

NOTICE.

the Common Council of the City of

of Taylor Avenue to the south line of

At the south line of Taylor Avenue

OLOF ANDERSON.

Toma SAR BARLING

At the intersection of Grand Avenue base of grades, and at the intersection of Grand Avenue and the west line of McCure's Astoria at 285 feet above the base of grades. The street shall be level from north to south and between the points designated east and west on a straight and even slope.

OLOF ANDERSON. Auditor and Police Judge of the City

of Astoria. Astoria, Oregon. August 6th, 1906.

8-9-10t.

NOTICE.

NOTICE IS HEREBY GIVEN THAT the Common Council of the City of Astoria has declared its determination to-wit: and intention to establish the grade on Hume Avenue from the south line of Commercial Street to the south line of Duane Street, so that said grade when so established will be at the following Alameda Avenue at 73 ft. above the elevations above the base of grades the City of Astoria:

At the south line of Commercial street at 60 feet above the base of grades.

At the north line of Duane Street at 100 feet above the base of grades.

At the south line of Duane Street at 103 feet above the base of grades, and between said places designated the alope.

OLOF ANDERSON. Auditor and Police Judge of the City of Astoria. Astoria, Oregon. August 6th, 1906.

8-9-10t.

NOTICE.

ing elevations above the base of grades. to-wit:

At the west line of Fourth Street at 198.3 feet above the base of

NOTICE IS HEREBY GIVEN THAT section of Harrison Avenue and Eleventh moving the old decking of the street NOTICE IS HEREBY GIVEN, THAT The Board of Equalization of Clatsop and intention to establish the grade on base of grade at the South line. At the ing up the stringers and filling in around and intention to repair Bond street from Oregon, on Monday, August 27. 1906, Grand Avenue from the east line of Me-Third Street to the west line of Me-Twelfth street at 135 ft. above the base the established grade when improved, Forty-second street to the West line of Saturday. September 1. 1906, to public-Clure's Astoria so that said grade, when of grade at the North line and at 137 and placing two new caps at the june- Forty-fourth street. From a point 15 ly examine the assessment roll for the so established, will be on the following it, above the base of grade at the South tion between the west line of Tenth feet west of the east line of Forty-see- year 1906, and correct all errors in elevations above the base of grades, as line; at the west line of Shively's As- street, and replanking the street from ond street to a point 132 feet west of valuation, description or equalities of toria, at 107 ft, above the base of curb to curb from said east line of the west line of Forty-fourth street the land, lots or other properties and it At the intersection of Grand Avenue grades. Between said points above Ninth street to the west line of Four- repair shall consist of replanking the shall be the duty of all parties interand Third Street at 235 feet above the designated the street shall be on an teenth street with good sound yellow street on the existing stringers with ested to appear at that time and place fir lumber. 4 inches in thickness by 12 covering planking 4 inches in thickness for the purpose of correcting any errors inches in width, the planking to extend by 12 inches in width to the present that may appear in said assessment and Second Street at 260 feet above the Auditor and Police Judge of the City from one foot outside of the rail of the width, excepting the portion covered by [roll. street car track to the curb. And from the right of way of the Astoria Electric

the east line of Thirteenth street to the Company's street railway track, and 8-9-10t. west line of Fourteenth street. upon that the portion from a point 132 feet said planking when laid and nailed, the west of the west line of Forty-fourth decking of the street shall be coated to street to the west line of Forty-fourth the thickness of 15 inch with a mixture street shall be repaired by grading the of elastic cooked asphalt, coment and same to its full width and by planking NOTICE IS HEREBY GIVEN THAT sand spread upon the decking when the the same to the width of ten feet on In the Circuit Court of the State of same is clean and dried and rolled with each side of the Astoria Electric Com- Oregon for the County of Multnomah. Astoria has declared its determination a hot asphalt roller to present a smooth and intention to establish the grade on surface. Said asphalt to be spread from ering planking to be three inches in Traders' Insurance Company, et al.

charge,

thereof.

of Astoria

Melbourne Avenue from the south line the curb to the street car track. In matters of detail said improvement throughout said improvement two new | Notice is hereby given that the under-Columbia Avenue, so that the grade of shall be constructed according to the said street when so established shall plans and specifications therefor to be be at the following elevations above the prepared by the City Surveyor as nance No. 71 of the City of Astoria. nance No. 1901 and any matter of construction and drainage found necessary to make the improvement safe or subyellow fir lumber. at 26 ft, above the base of grade on stantial shall be done by the contractor

bourne Avenue. At the North line of charge, The City Surveyor has been directed

base of grades on the east line and 79 to make and file with the Auditor and as established by Ordinance No. 71 of ft, above the base of grades on the Police Judge of the City of Astoria, west line of Melbourne Avenue; at the plans and specifications for the con-South line of Alameda Avenue at 75 struction of said improvement and estift, above the base of grades on the mates of the costs and expenses East line of Melbourne Avenue and at thereof.

SI ft. above the base of grades on the That the costs and expenses of conwest line of Melbourne Avenue; at the structing said improvement shall be north line of Columbia Avenue at 117 defrayed by special assessment upon the ft, above the base of grades on the east lots lands and premises benefitted by street shall be upon a straight and even line of Melbourne and at 120 ft, above the same which said lots, lands and the base of grades on the west line of premises are included in the special as-Melbourne Avenue; at the center line sessment district including all lots. of Columbia Avenue at 122 feet above lands and premises so benefitted to-wit: the base of grades on the east line of Commencing at the northwest corner Melbourne Avenue, and at 125 ft. above of lot 8 in Block 25 in that part of the the base of grades on the west line of City of Astoria as laid out and recorded the intersection of Melbourne and Co- by John McClure and extended by

lumbia Avenue will be at the center Cyrus Olney, and runnning thence East line of Columbia Avenue at 136 ft. through the middle of blocks 25, 59, 58 NOTICE IS HEREBY GIVEN THAT above the base of grades on the east and 57 in McCiure's Astoria, and Tract line of Melbourne Avenue and at 140 "A" of McClure's 'Astoria, as laid out the Common Council of the City of ft. above the base of grades on the west and recorded by the Astoria Real Es-Astoria has declared its determination line of Melbourne Avenue, at the South tate and Exchange Company, to the and intention to establish the grade on line of Columbia Avenue at 140 ft. above northeast corner of lot 5 in said Tract Franklin Avenue from the west line the base of grade on the South side of "A," and running thence south along of Fourth Street to the west line of Melbourne Avenue and at 142 ft, above the east line of tract "A" and also along Third Street, so that said grade, when the base of grades on the west line of the east line of Block 136 in that part Block 112 in Adair's North Addition to of the City of Astoria, as laid out and the Port of Upper Astoria. OLOF ANDERSON.

recorded by John M. Shively, to the Auditor and Police Judge of the City southeast corner of said block 136 in Auditor and Police Judge of the City ers of the Odd Fellows' Land & Buildsaid Shively's Astoria, and running,

the Common Council of the City of County, Oregon, will attend at the office Astoria has declared its determination of the County Clerk of Clatsop County.

> T. S. CORNELIUS, Assessor, Clatsop County, Oregon Astoria. Oregon, August 6, 1906. 8-5-28t. (D. & W.)

RECEIVER'S NOTICE.

pany's street railway track. The cov- | Eleanor Olmstead, plaintiff, vs. The thickness by 12 inches in width and defendants.

stringers 4 inches in thickness by 8 signed has been appointed by the aboveinches in width shall be placed on each entitled court in the above-entitled cause base of grades as established by ordi- hereinafter provided and general ordi- shall be constructed where the same defendant. The Traders' Insurance Comside of the street, and new handrall receiver for the State of Oregon, of the now exists on the old street. All ma- pany of Chicago, Illinois, and that by terial used shall be good sound red or order of the said court, all persons havbg claims, against the said defendant, In matters of detail said improvement | The Traders' Insurance Company, arising the East and also west lines of Mel- whether specified or not, without extra shall be constructed according to the on policies issued in Oregon are required plans and specifications therefor to be to present the same to the undersigned, prepared by the City Surveyor as at the address below given on or before hereinafter provided and general ordi- the 31st day of October, 1906, and if not nance No. 1901 and any matter of con- so presented, the same will not particistruction and drainage found necessary pate in the distribuation of the funds of to make the improvement safe or sub- the said defendant company .in the hands

> stantial shall be done by the contractor of the receiver. whether specified or not, without extra Notice is further given that all return premiums will be computed from The City Surveyor has been directed the 5th day of May, 1906, the date of to make and file with the Auditor and the insolvency of the said The Traders' properly verified promptly to the receiver with the surrender of their policies.

Address McKay Building. Portland, MORNING ASTORIAN Oregon. Is on Sale in Dated June 25, 1906. Astoria at A. F. FLEGEL and Adair's Port of Upper Astoria; South BEACH & SIMON, N. GRIFFIN'S BOOKSTORE. Attorneys for Receiver. 7-16-30t. UTZINGER'S NEWS DEPOT. NOTICE TO STOCKHOLDERS. OCCIDENT HOTEL OFFICE. The annual meeting of the stockhold-FRED BPOWN Both Stores

1-8-4t

For the most delicit ICE CREAM

sap enough, isn't it 7 That is all it cost

Jell-O IceCream Powder

and it can be made and frozen in 10 minutes. Simply stir contents of one package into a quart of milk and freeze. No cooking, beating or fusing and freeze. No cooking, heat-add, as everything but the ice and milk is contained in the package, and approved by Pore Food Commissioners. Five kinds: Chocointe, Vanilla, Lemon, Strawberry and Unflavored,

If your grocer hasn't it, send his se, to us for two packages. Ill lecipe Book Mailed Free, The Genesee Pare Food Co., Le Roy, N. 1

Summer Diarthoea in Children. During the hot weather of the summer months the first unnatural looseness of a child's bowels should have immediate attention, so as to check the disease before it becomes serious. All that is necessary is afew doses of Chamberlain's Cholic, Cholera and Diarrhoea Remedy followed by a dose of Castor oil to cleanse the system, Rev. M. O. Stockland, pastor of the first M. E. Church of Little Falls, Minn., writes: "We have used Chamberlain's Colic. Cholera and Diarrhoea Remedy for several years

and find it a very valuable remedy, especially for summer disorders in children." Sold by Frank Hart, leading druggist.

"What kind of a memory have you?" "Bad-very bad."

"In what particular !"

"It remembers things up that were better forgotten."-Pick-Me-Up,

Rheumatism

When pains or irritation exist on any part of the body, the application of Ballard's Snow Liniment gives prompt relief. E. W. Sullivan, Prop. Sullivan House, El Reno, O. T., writes, June 6, 1902: "I take pleasure in recommending Ballard's Snow Liniment to all who are afflicted with rheumatism. It is the only remedy I have found that gives immediate relief." 25c 50c and \$1.00. Sold by Hart's drug store.

. JOS. JACOBS, CIGAR STORE.

SPICES.

COFFEE, TEA

BAKING POWDER

FLAVORING EXTRACT

Absolute Purity, Finest Flavor,

Greatest Strength, Reasonable Prices.

CLOSSET & DEVERS

PORTLAND, OREGON.

Unprecedented

Success of

DR. G. GEE WO

CHINESE DOCTOR

Who is known

throughout the United

States on account of

his wonderful cures.

THE GREAT

No poisons nor drugs used. He guaran-

tees to cure catarrh, asthma, lung and

throat trouble, rheumatism, nervousness,

stomach, liver, and kidney, female complaints and all chronic diseases. SUCCESSFUL HOME TREATMENT.

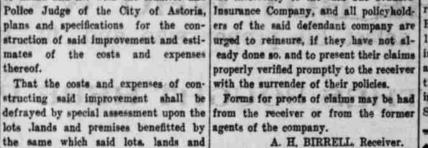
If you cannot call write for symptom blank and circular, inclosing 4 cents in

THE C. GEE WO MEDICINE CO.

1624 First St., Corner Morrison, PORTLAND, OREGON.

Ό

O



At the intersection of Franklin Avenue and Third Street at 221.6 feet above the base of grades, and that between said points above designated, said street NOTICE OF MEETING OF BOARD OF shall be on an even slope.

OLOF ANDERSON. Auditor and Police Judge of the City of Astoria.

Astoria, Oregon. August 6th, 1906. 8-9-10t.

NOTICE.

evations, to-wit:

At the north line of Exchange Street at 190 feet above the base of grades. At the south line of Exchange Street

at 193 feet above the base of grades. At the intersection of Third Street and Franklin Avenue at 221.6 feet above the base of grades, and at the intersection of Third Street and Grand Avenue at 235 feet above the base of grades, and between said points above designateed the street shall be upon an even slope.

OLOF ANDERSON.

Auditor and Police Judge of the City of Astoria.

Astoria, Oregon. August 6th, 1906.

NOTICE.

NOTICE IS HEREBY GIVEN THAT Astoria has declared its determination north line of Grand avenue to the south and intention to re-establish the grade on Harrison Avenue from the East line of Ninth street to the West line of Shively's Astoria so that said grade when so established will be at the following elevations above the base of grades, to-wit:

At the intersection of Harrison Avenue and Ninth street at 149.5 ft. above

at the South line; at the intersection of Astoria has declared its determination Harrison Avenue and Tenth street at and intention to repair Commercial 131 ft. above the base of grade at the street from the East line of Ninth street of Astoria.

Astoria, Oregon. August 6th, 1906. 8-9-10t.

EQUALIZATION.

NOTICE IS HEREBY GIVEN THAT oublic ways as a board of equalization all lots, lands and premises within said to-wit: the Common Council of the City of to equalize and correct special assess- district, which said lots, lands and Astoria has declared its determination ment roll No. 124 made for the purpose premises are benefited by said repair, the East line of Lincoln Avenue at 105 and intention to establish the grade on of defraying the costs and expenses of and which are as follows: Third Street from the north line of Ex- constructing a drain on Melbourne avechange Street to the south line of Grand nue through the alley-way running of Taylor's avenue.

writing.

OLOF ANDERSON.

of Astoria.

NOTICE OF MEETING OF BOARD OF EQUALIZATION.

Notice is hereby given, that Saturday the 18th day of August. 1906, at the hour of 2 o'clock P. M., in the Council Chambers in the City Hall of the City of Astoria has been fixed as the time and place of the meeting of the board of 8-9-10t. assessors and committee on streets and public ways as a board of equalization to equalize and correct special assessment roll No. 125 made for the purpose

line of Exchange street.

All objections must be presented in writing.

OLOF ANDERSON. Auditor and Police Judge of the City of Astoria. 8-8-10t.

NOTICE OF IMPROVEMENT.

the base of grade at the North line and NOTICE IS HEREBY GIVEN, THAT at 152.5 ft, above the base of grades the Common Council of the City of writing.

thence west along the south line of block 136 to the southwest corner of said block 136, thence north on the west line of block 136 to the point where the west line of said block 136 would be intersected by the south line of lot 4 NOTICE IS HEREBY GIVEN THAT

in block 62 in McClure's Astoria if ex-Notice is hereby given, that Saturday tended easterly on a straight line; Astoria has declared its determination the 18th day of August, 1906, at the thence running west through the middle and intention to establish the grade on and place of the meeting of the board of on the west line of blocks 26 and 25 to

The north half of blocks 26, 60, 61 and center line of the street at 110 feet

in Clatsop County, Oregon.

OLOF ANDERSON.

of Astoria.

NOTICE OF MEETING OF BOARD OF EQUALIZATION.

hour of 2 o'clock P. M., in the Council of blocks 62, 61, 60 and 26 in McClure's Columbia avenue from the east line of Chambers in the City Hall of the City Astoria to the southwest corner of lot Lincoln Avenue to the West line of Melof Astoria has been fixed as the time 1 in block 26, and thence running north bourne Avenue, so that the grade when so established will be on the following

On the North half of the street at

premises are included in the special as-

sessment district including all lots.

lands and premises so benefitted to-wit:

North half of Blocks 6 and 7 in

half of Block 105 in Adair's Port of

OLOF ANDERSON.

Upper Astoria, as laid out and recorded

NOTICE.

62 in that part of the City of Astoria above the base of grades on Avenue so that said grade when so es- through Block 17 in Taylor's Astoria to as laid out and recorded by John Me- the North side of the street and 110 ft. tablished, shall be at the following el- a point 70 feet south of the south line Clure, and the south half of blocks 25, above the base of grades in the center 59, 58, and 57, in McClure's Astoria, and line of the street; at the Southwest All objections must be presented in the south half of tract or block "A" in corner of Block 19 at 132 ft. at the McClure's Astoria, as laid out and re- North line of the street, and 134 ft. in corded by the Astoria Real Estate & the center line of the street; at the Auditor and Police Judge of the City Exchange Co., and all of block 136 in East line of Melbourne Avenue at 117 8-8-10t. that part of the City of Astoria as laid ft. above the base of grades on the out and recorded by John M. Shively North line of the street and at 122 ft.

at the center line of the street; at the West line of Melbourne at 120 ft. above Auditor and Police Judge of the City the base of grades at the North line of the street, and 125 ft. above the base 8-9-9t. of grades at the center line of the street, and on the South half of the street the grade shall be as follows:

At the East line of Lincoln Avenue at the South line of the street at 112 ft. at the center line of the street 110 ft. at the west line of Lincoln Avenue, at

Notice is hereby given, that Saturday the South line of the street 112 feet, the 18th day of August. 1906, at the and at the center line at 110 ft. above hour of 2 o'clock P. M., in the Council the base of grades, and at the Southof defraying the costs and expenses of Chambers in the City Hall of the City west corner of Block 19 in Taylor's Asconstructing a sewer on Eighteenth of Astoria has been fixed as the time toma at 136 ft. above the base of the Common Council of the City of street from a point 15 feet south of the and place of the meeting of the board of grades at the South line of Columbia assessors and committee on streets and Avenue and 134 feet at the center line public ways as a board of equalization of Columbia Avenue. At the East line to equalize and correct special assess- of Melbourne Avenue at 140 feet above ment roll No. 123 made for the pur- the base of grades on the South line pose of defraying the costs and expenses of Columbia Avenue and 138 ft. above of improving Fourth street from the the base of grades at the center line of north line of Astor street to the south Columbia Avenue at the west line of rail of the railroad track of the Astoria Melbourne Avenue, 142 ft. at the South

& Columbia River Railroad Company. on line of Columbia Avenue and 140 ft. at the center line of Columbia Avenue. Water street. OLOF ANDERSON. All objections must be presented in

OLOF ANDERSON.

Auditor and Police Judge of the City 8-8-10t.

ing Association will be held on Thurs-8-9-9t. day, August 23, 1906. at 2 o'clock p. m. at Odd Fellows' Hall. JOHN HAHN Secretary.




Properties and Business of all kinds sold quickly for eash in all parts of the United States. Don't wait. Write toand place of the meeting of the board of on the west line of blocks 26 and 25 to so established will be on the following day describing what you have to sell assessors and committee on streets and the place of beginning, and containing elevations above the base of grades, and give cash price on same,

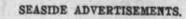
IF YOU WANT TO BUY any kind of Business or Real Estate the East line of Lincoln Avenue at 108 anywhere, at any price, write me your ft, above the base of grades, and in the requirements. I can save you time and money.

DAVID D. TAFF. THE LAND MAN 415 Kansas Avenue, TOPEKA, - KANSAS,

THE AMERICAN Collection Agency



TOPEKA, KANSAS. ANTHONY P. WILSON, Attorney




Lewis & Co., Druggists Full line of drugs, souvenirs, stationery, confectionery and soda waters. Office

of Dr. Lewis at drug store. Bridge street end of the bridge.



Modern and Up-to-Date Electric lights, hot and cold water; free 'bus to all trains. Rates. \$2.00 per day and up. 8-9-10t. SEASIDE, OREGON.



-

stamps.

