OREGON CIT'S ENTERPRISE, FRIDAY, JULY 23, 1915.

Summons

In the Circuit Court of the State of Oregon, for Clackamas County. Bortha Murphy, Plaintiff,

George Murphy, Defendant. To George Murphy, shove named de-

fendant; In the name of the State of Oregon, and answer the complaint filed against state of Oregon, this 18th day of June, you, in the above entitled mult, on or A. D., 1915. before the 30th day of July, 1915, said date being the expiration of six weeks from the first publication of this sum mons, and if you fall to appear or answer said complaint, for want thereof the plaintiff will apply to the court for the relief prayed for in her complaint, to wit:

For a decree dissolving the boads of matrimony now existing between the plaintiff and defendant for the restoration of plaintiff's maiden name, Bertha Fanning. This summons is published by order of Hon. Geo. R. Bagley, Judge of the Circuit Court, which order was made on the 15th day of June, 1915, and the time preacribed for publication thereof is six weeks, beginning with the issue dated Friday June 18th, 1915, and continuing each week thereafter to and including Friday, July 30th, 1915.

J. B. RYAN, Attorney for Plaintiff. 914 Lewis Bldg., Portland, Ore.

Sheriff's Sale.

Betsy Tellefson, Plaintiff. ¥8.

R. F. Larkins, David N. Bridenstine, sale of the following described real Phobe S. Bridenstine and G. T. property now held under attachment

cree and an execution, duly issued out and upon this writ, commanding me to make sale of the following described real property, situate in the county

of Clackamas, state of Oregon, to-wit: Beginning on the South line of D.

L. C. of Thomas Waterbury, No. 38. in T. 3, S. R. 3 E. of the W. M .-- 18.80

chs. West of the S. E. corner of said D. L. C., thence along the top of the hill North 14 degrees West 2.50 chs.; thence North 23 degrees West 3.50 chs.; thence North 40 degrees, 20 minutes West, 2.75 cha.; thence North 14 degrees, 45 minutes West 1.25 chs.; thence North 54 degrees 40 minutes West up to a point of hill 2.60 chs. to a stake; thence North 26 degrees, 15 minutes West 1 chain; thence North 8 degrees, 45 minutes West 3.50 chs.; thence North 2 degrees West .94 of a chain to a fence corner, and being the S. E. corner of land conveyed by Knut Tellefson to Martin Tellefson, as recorded in Book 66 of Deeds at page

taining five acres, more or less.

lerson, Judge of the County Court of make sale of the following described or less, save and excepting a certain

(Heal of Court) Attest: J. M. HARRINGTON, County Clerk.

HAMMOND & HAMMOND. Attorneys for Administrator.

Sheriff's Sale.

in the Circuit Court of the State of Oregon, for the County of Clacka-TRAN.

Levi Robbins and O. W. Robbins, partners as Robbins & Son, Plaintiff, ×#.

Frank Arquoit and John Arquoit, Jr., Defendants.

State of Oregon, County of Clacka-

man,-as. By virtue of a judgment order, deroe and an execution, duly issued out of and under the seal of the above en- thereof, to satisfy said execution, judg titled court, in the above entitled cause, to me duly directed and dated all accruing costs. the 10th day of June, 1915, upon a

judgment rendered and renewed and entered the second time in said court on the 5th day of June, 1915, in favor of Levi Robbins and O. W. Robbins, In the Circuit Court of the State of partners as Robbins & Son, Plaintiff, Oregon, for the County of Clacka-maa. Arquoit, Jr., Defendants, for the sum of \$164.05, and the costs of and upon this writ, commanding me to make

Beebe, Defendants. State of Oregon, County of Clacka-mas, state of Oregon, to-wit:

The E. 5 of the S. E. 5, Sec. 10, T.

5, 8, R, 3 E, of W. M. By virtue of a judgment order, de-Now, therefore, by virtue of said of and under the seal of the above en. execution, judgment order and decree, titled court, in the above entitled and in compliance with the commands cause, to me duly directed and dated of said writ, I will, on Saturday, the State of Oregon, County of Clackathe 14th day of July, 1915, upon a 31st day of July, 1915, at the hour of judgment rendered and entered in said 2:00 o'clock P. M., at the front door court on the 14th day of July, 1915, of the County Court House in the cree and an execution, duly issued out enter into contract within ten days, in favor of Betsy Tellefson, Plaintiff. City of Oregon City, in said county of and under the scal of the above in case his bid is accepted. and against R. P. Larkins, David N. and state, sell at public auction, sub- entitled Court, in the above entitled Bridenstine, Phebe 8. Bridenstine and ject to redemption, to the highest bid. cause, to me duly directed and dated G. T. Beehe, Detendants, for the sum der, for U. S. gold coin cash in hand, the 23rd day of June, 1915, upon a judgof \$5959.09, with interest thereon at all the right, title and interest which ment rendered and entered in said the rate of 6 per cent per annum from the within named defendants or either the 14th day of July, 1915, and the fur- of them, had on the date of the judgther sum of \$250.00, as attorney's fee, ment herein or since had in or to the tiff, and against W. J. Cederson, Mrs. above described real property or any Emma Welen, Mrs. Matilda Norby, and disbursements, and the costs of part thereof, to satisfy said execution, Mrs. Marianna Oldsdoter, Christiana judgment order, decree, interest, costs and all accruing costs. W. J. WILSON,

Sheriff of Clackamas County, Oregon By E. C. HACKETT, Deputy.

1915.

Sheriff's Sale. In the Circuit Court of the State of Oregon, for the County of Clacka- ficient could not be found, then out of the date hereof. mas.

W. R. Stokes and S. E. Wooster, Plaintiffs.

V8 Jas. W. Pattison and Mary Pattison, his wife; G. P. Henderson and Ella M. Henderson, his wife, and the Oregon City Hospital Co., a corporation, Defendants.

State of Oregon, County of Clacka-

By virtue of a judgment order, de-160; thence North 891 degrees West of and under the seal of the above en- ate and being in the County of Clackafollowing said fence and on the S. line of said Martin Tellefson land 39 cause, to me duly directed and dated Lot two (2) in Tract fifty source of the said the said the same set of the said the said the same set of the same set the 16th day of June, 1915, upon a in First Subdivision of Portion of Oak date hereof.

feet to the place of beginning, con- ison, Defendants, for the sum of utes West 51.25 chains to the west line \$3517.22, with interest thereon at the of said D. L. C., 30 chains Bouth 0 deg As prayed for in the petition of rate of 6 per cent, per annum from the 38 minutes west from the Northwest

of Clackamas, state of Oregon, to wit: veyed-James Fee and quarter of Bection Eighteen (18), of Clackamas and state of Oregon.

one (1) West of the Willamette Me cution, judgment order and decree, ridian

and in compliance with the commands 10 o'clock A. M., at the front door of 31st day of July, 1915; at the hour of Oregon City, in said County and State, ened. 11 o'clock A. M., at the front door of the County Court House in the City of Oregon City, in said County and U. S. gold coin cash in hand, all the It appea of Oregon City, in said County and State, sell at public auction, subject right, title and interest which the to redemption, to the highest bidder, within named defendants or either of been deposited with the County Clerk. for U. S. gold coin cash in hand, all them, had on the date of the mort-

the right, title and interest which the sage herein or since had in or to the within named defendants or either of above described real property or any described real property or any part and all accruing costs.

ment order, decree, interest, costs and Sheriff of Clackamas County, Oregon. W. J. WILSON.

Sheriff of Clackamas County, Oregon. By E. C. HACKETT, Deputy Dated, Oregon City, Ore., July 2nd,

Sheriff's Sale on Execution. In the Circuit Court of the State of Oregon, for the County of Clacks- line crosses said stream.

mas Mrs. Ellen Cederson, Plaintiff,

1915

W. J. Cederson, Mrs. Emma Welen,

William Cederson, deceased, Defendants.

favor of Mrs. Ellen Cederson, Plain-Defendants, for the sum of \$215.46, with interest thereon at the rate of 6 per cent. per annum from the 21st day

Now, therefore, by virtue of said ex-

ecution, judgment order and decree, and in compliance with the commands of said writ, being unable to find any personal property of said defendant's. Lot two (2) in Tract fifty-seven (57)

W. J. WILSON.

Sheriff's Sale.

By E. C. HACKETT, Deputy.

JULY 1915. Wm. Hammond, the administrator of 22nd day of June, 1915, and the fur-the estate of Margret Phillips, de ther sum of \$200.00, as attorney's fee, stone 12x9x5 marked "G, H. A."; L. Higgins, et al., for the vacation ceased, filed therefor, in this court on the 18th day of June, A. D., 1915. Witness, the Honorable H. S. An-Referred to County Board of Road

Ordered dismissed.

en M. Elliott for County Road. Laid over until July 23, 1915. In the matter of the report of the

of said writ, I will, on Saturday, the the County Court House in the City of clared county roads and ordered op-

In the matter of the Hans Henning It appearing that the damages as

road and ordered opened. In the matter of the deed from

herein or since had in or to the above judgment order, decree, interest, costs County for road purposes. W. J. WILSON,

By E. C. HACKETT, Deputy. Road District No. 60. Dated, Oregon City, Ore., July 2nd,

Bids for Bridge Construction.

Notice is hereby given that sealed roposals for the reconstruction of the bridge across Sandy river, near the place where the Bull Run water pipe

1915

Said proposals will be opened of July 23rd at 11 o'clock a. m. and shall be for the construction of a cemen pler at the western end of the bridge tle indemnity. Mrs. Matilda Norby, Mrs. Marianna and the renewal of the wood work ac Oldsdoter, Christiana Nelsdoter and cording to plans and specifications on Anders Nelson, heirs at law of file at the office of the county clerk Each bidder will be required to de Hale, \$12.50. posit with the county clerk a certified

check for 5 per cent. of the amount of his bid which shall be forfeited to By virtue of a judgment order, de- Clackamas County in case he fails to

> The County Court reserves the right to reject any and all bids.

> > H. S. ANDERSON.

court.

The

ton Heights.

County Judge

Notice to Creditors.

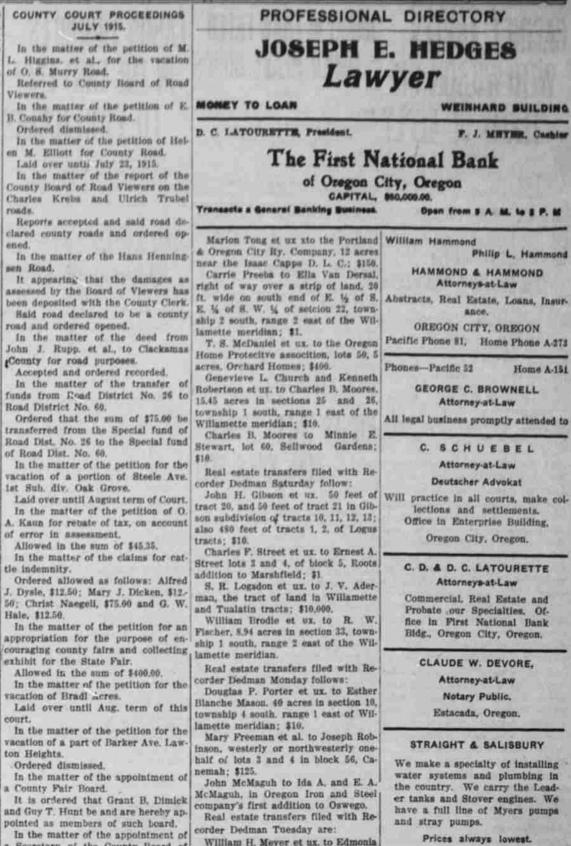
Notice is hereby given that the un dersigned has been duly appointed by the County Court of the State of Oregon for the County of Clackamas administrator of the estate of Daniel Erb, deceased. All persons having claims against said estate are herea Secretary of the County Board of by required to present them to me Health of Clackamas County. \$34.50, costs and disbursements, and the costs of and upon this writ, com-the costs of and upon this writ, com-It is ordered that Dr. O. A. Weish be Route No. 2, properly verified as by and he is hereby appointed to such erty of said defendants, and if suf-

Date of first publication Friday, July 16, 1915. ALBERT D. ERB.

Executor of the estate of Daniel Erb, deceased.

Notice to Creditors.

Notice is hereby given that the un Doan's Kidney Pills are helping dersigned has been duly appointed by the County Court of the State of Orethousands. They are for kidney backache: gon for the County of Clackamas ad-And other kidney ills. I did on the 25th day of June, 1915, du- ministrator of the estate of Robert ly levy upon the following described Bartsch, deceased. All persons hav-Here is Oregon City proof of their merit: cree and an execution, duly issued out real property of said defendants, situ- ing claims against said estate are here. James Wilkinson, 201 Fourteenth by required to present them to me at the office of L Stipp, Oregon City, St., Oregon City, says: "I had to get Oregon, properly verified as by law up often at night on account of kidup often at night on account of kid. Pulp & Paper company, % of block ney weakness and I suffered from "I" in south Oswego addition; \$1. required, within six months from the pains and aches in my back. My



William H. Meyer et ux. to Edmon Mills. 40 acres in section 16, township 720 Main St. 3 south, range 1 west of Willamette meridian; \$100. Elizabeth Boyer to Frank Gasser. N. E. 1/4 of section 20, township 5 Office Phones-Pacific Main 405;

F. T. Griffith et ux. to Willamette

Pulp & Paper company, 1-16 interest

F. T. Griffith et ux. to Willamette

in block "I" in south Oswego: \$1.

south, range 1 east of Willamette me- Residence-Home B-214. Home A-270. WILLIAM M. STONE R. F. Deter et ux, to John W. Rich-Attorney-at-Law Beaver Bldg., Room 6 ards and Joseph Clohessy, lots 9 and 12. in block 3, in Morris subdivision; OREGON CITY - - - OREGON F. T. Griffith et ux, to Willamette O. D. EBY Pulp & Paper company 3-16 interest in block "I" south Oswego; \$1.

Attorney-at-Law Money loaned, abstracts furnished, land titles examined, estates settled, general law business. Over Bank of Oregon City.

Phone 268W

Oregon City

J. A. LIZBERG, Abstractor-See him for Abstracts of Title, Loans, Real G. D. Boardman et ux. to E. H. Beck-Estate, Insurance, Deeds, Mortgages and any facts in any Public Record. Office, 718 Main Street, Oregon City, Oregon.

fendants on and after the date of said

upon this said writ.

at law of William Cederson deceased, Cated, Oregon City, Ore., July 2nd, of June, 1915, and the further sum of

the real property belonging to said de-

Judgment, to satisfy said sum of \$215.46 and interest, and also the costs

you are hereby required to appear the County of Clackamas, for the real property, situate in the county road about 30 feet wide heretofore con- B. Conahy for County Road. -Her The South half of the Boutheast Said land being situated in the county Township three (3) South of Range Now, therfore, by virtue of said excand in compliance with the commands County Board of Road Viewers on the

Now, therefore, by virtue of said of said writ, I will, on Saturday, the Charles Krebs and Ulrich Trubel execution, judgment order and decree, 31st day of July, 1915, at the hour of roads.

Haid road declared to be a county

them, had on the date of the mortgage part thereof, to satisfy said execution. John J. Rupp. et al., to Clackamas

Accepted and ordered recorded. In the matter of the transfer of

funds from Road District No. 26 to Ordered that the sum of \$75.00 be transferred from the Special fund of Road Dist. No. 26 to the Special fund

of Road Dist. No. 60, In the matter of the petition for the vacation of a portion of Steele Ave. 1st Sub. div. Oak Grove.

thence S. 4.53 chs. to the S. E. corner road purposes.

Now, therefore by virtue of said exein compliance with the commands of said writ, I will, on Saturday, the 14th of Oregon City, in said County and in said section. the County Court House in the City to redemption, to the highest bidder, for U. S. gold coin cash in hand, all the right, title and interest which the within named defendants or either of sage herein or since had in or to the and in compliance with the commands above described real property or any part thereof, to satisfy said execution. judgment order, decree, interest, costs

and all accruing costs. W. J. WILSON. Sheriff of Clackamas County, Oregon

By E. C. HACKETT, Deputy. Dated at Oregon City, July 16th. 1915.

Citation

In the County Court of the State of Oregon, for the County of Clackamins.

In the matter of the estate of Mar gret Phillips, deceased.

To Mary Warren, Guy B. Phillips, Sam uel B. Phillips, William C. Phillips, Mabel Phillips, Hazel Phillips, Clarence Phillips, Orval Phillips, Ralph Phillips and Gladys Phillips, heirs of Margret Phillips, deceased, and all others unknown.

In the name of the State of Oregon You and each of you are hereby required and cited to be and appear in the above entitled Court at the Aug- O. W. Eastham, Daisy B. Eastham, P. ust term thereof, to-wit, on Monday, August 9th, 1915, at ten o'clock A. M. of said day, and to then and there show cause, if any there be why an order of sale should not be granted. for the sale of the following described property, to-wit:

feet from the Northwest corner of the 22nd day of June, 1915, upon a thence South 64 degrees, West 704.20 pany, S. J. Kaminsky and Fred B. Mad-

judgment rendered and entered in said Grove, according to the plat of said of said Cromer land a re-entrant corn- court on the 16th day of March, 1915. First Subdivision of Portion of Oak er of land here described; thence W. in favor of W. R. Stokes and S. E. Grove, filed and recorded in the ofer of land here described; thence W. along Cromer's S. line 11 chs. to a post; thence S. 22 degrees 25 minutes Wooster, Plaintiffs, and against Jas. Wooster, Plaintiffs, and against Jas. thence S. 22 degrees 25 minutes W. Pattison and Mary Pattison, his for Clackamas County, Oregon. MAX BARTSCH. Administrator of the estate of Robert Bartsch, deceased. 15.95 chs. to the S. line of said wife; G. P. Henderson and Ella M. Waterburg claim; thence E along the Henderson, his wife; the Oregon City Waterburg claim, thence E, along the S, line of said claim and said line pro- Hospital Co., a corporation, Defend-o'clock A, M., at the front door of the jected 47.44 chs. to a point directly S ants, for the sum of \$6917.75, with of the point of beginning to a stone interest thereon at the rate of 6 per gon City, in said county and state, sell marked "X"; thence N. 2 chs. to point cent. per annum from the 16th day of of beginning, containing \$9.47 acres. March, 1915, and the further sum of Exclusive of public highways. Exclu- \$500.00, as attorney's fee, and the fursive also of a strip of land 20 feet ther sum of \$62.60, costs and disbursewide along the S. boundary between ments, and the costs of and upon this the S. W. corner of the tract above writ, commanding me to make sale of described East to the county road, the following described real property, since had in or to the above described said work, may file same with the which strip is used and reserved for situate in the county of Clackamas, state of Oregon, to-wit: Beginning at a stake in the center

Now, therefore by virtue of said exe-cution, judgment order and decree, and in compliance with the commands of Range 4 East of W. M., running thence Sheriff of Clackamas County, Oregon. North 92 rods; thence West 80 rods; thence South 92 rods; thence East 80 10 o'clock A. M., at the front door of rods to place of beginning, containing Dated, Oregon City, Oregon, July 2nd, 1915.

Also the following: the N. E. 14 of State, sell at public auction, subject the S. W. 14 Sec. 26, Tp. 3, S. R. 4 E. In the Circuit Court of the State of 11 o'clock August 6, 1915, for 50 cords W. M., containing 40 acres more or mas. 1088

Now, therefore, by virtue of said E. W. Randolph, Plaintiff, V8. execution, judgment order and decree Will and Testament of Eleanor Van Sist day of July, 1915; at the hour of Allen and Annetta Lynch, Defend-

1:30 o'clock P. M., at the front door of the County Court House in the City ants. of Oregon City, in said county and State of Oregon, County of Clacka mas,-ss. state, sell at public auction, subject to

By virtue of a judgment order, de redemption, to the highest bidder, for cree and an execution, duly issued out WANTED to hear from owner of good U. S. gold coin cash in hand, all the right, title and interest which the of and under the seal of the above enwithin named defendants or either of titled court, in the above entitled them, had on the date of the mortgage cause, to me duly directed and dated herein or since had in or to the above the 24th day of June, 1915, upon described real property or any part judgment rendered and entered in said thereof, to satisfy said execution, judg-ment order, decree, interests, costs and favor of E. W. Randolph, Plaintiff, and MOOSECAPTURE TROPH against Eugene H. Sholniere and Eu

all accruing costs, W, J. WILSON. Sheriff of Clackamas County, Oregon.

Van Allen and Annetta Lynch, De-By E. C. HACKETT, Deputy. fendants, for the sum of \$2000.00, with Dated, Oregon City, Ore., July 2nd, interest thereon at the rate of 7 per

Sheriff's Sale.

1915.

In the Circuit Court of the State of Oregon, for the County of Clackamas.

D. E. Dahlberg, Plaintiff,

DeRoo, The Axe Logging Company, S. J. Kaminsky and Fred B. Madison, Defendants.

State of Oregon, County of Clackamas,---ss.

and State of Oregon, commencing at entitled court, in the above entitled as beginning at a granite stone source of the stone is a point North 26 degrees. West 30 cause, to me duly directed and dated is likely be cause. what was Block 89 of Gladstone; judgment rendered and entered in said utes East 23.15 chains from the Souththence North 26 degrees. West 325 court on the 22nd day of June, 1915, in west corner of said D. L. C., thence feet to a stake; thence North 64 de- favor of D. E. Dahlberg, Plaintiff, and South 87 deg. 15 minutes East 51.25 grees, East 662.1 feet to a point in the against O. W. Eastham, Daisy B. East chains to the line between the huscenter of what was Kenmore Street; ham, P. DeRoo, The Axe Logging Com-C.; thence North on said line 8.75

Date of first publication Friday, July 2, 1915. MAX BARTSCH.

And I will, on Saturday, the 31st L. STIPP, Attorney for Administrator. day of July, 1915, at the hour of 10

Notice.

Notice is hereby given that the County Court House in the City of Ore-County Surveyor of Clackamas County at public auction, subject to redemp- has filed in the office of the County tion, to the highest bldder, for U. S. Clerk his certificate showing that the gold coin, cash in hand, all the right, improvement of Road No. 148. executed title and interest which the within by Henry Cromer, has been completed. named defendants, or either of them. Any person firm or corporation having had on the date of said Judgment or objections to file to the completion of real property or any part thereof, to County Clerk within two weeks from satisfy said judgment order, decree, the date of the first publication of this interest, costs and all accruing costs. notice.

IVA M. HARRINGTON. County Clerk.

Notice-Wood.

Sealed bids will be received by the Board of County Commissioners at the County Court room, Oregon City, until pars; \$10.

Oregon, for the County of Clacka- of four foot cordwood, said wood to be sound first growth fir cut from green

timber, properly seasoned, and to be Eugene H. Shoiniere and Eugene H. that October 1, 1915. The right is ex-Shoinere as Executor of the Last pressly reserved to reject any and all ette meridian, 141.86 acres: \$2000. bids.

H. S. ANDERSON, County Judge. W. H. MATTOON and

A. H. KNIGHT. County Commissioners

farm for sale. Send cash price and addition to Portland; \$1. description. D. F. Bush, Minneapolis, Minn.



BARTON IS DEFEATED WITH THE

SCORE AT N TO 4.

GLADSTONE PARK, July 17 .-(Special)-The Moose team of Oregon City, which won the Chautauqua silver fifth consecutive game during the se-Batteries: Osborne and Bartholo- 2 south, range 1 east of the Willammy, for the Moose; Dillard and Doug-1 ette meridian; \$10.

CHICKESTER S PILLS SOLD BY DAUGGISTS EVERYWHERE

limbs were quite stiff. I used several witte and E. A. Beckwitte. 60 feet, boxes of Doan's Kidney Pills and they 180 feet more or less of block 1. Silver made me strong and well." spring addition; \$2500.

ridian: \$1.

Price 50c, st all dealers. Don't Fred Terry et ux. to G. D. Boardsimply ask for a kidney remedy-get man et ux., lot 11 in block 1. in Silver Doan's Kidney Pills-the same Mr. Spring addition; \$10. Wilkinson had. Foster-Milburn Co.,

William Ladd et ux. to F. B. Schoen-Props., Buffalo, N. Y. (Adv.) born, lot 23 in Ladd's subdivision, REAL ESTATE TRANSFERS. tracts 15, Hedges' addition to Oregon City; \$352.

Real estate transfers file/ with the county recorder Thursday were as fol-

GIVING OUT

Struggle Discourages Many a Citizen of Oregon City.

Enough to make any one "give out." \$10.

Around all day with an aching back,

Can't rest at night;

Hezekiah Johnson, No. 998; \$600. E. G. Caufield et ux. to Frank Bono lots 1, 2, 8and 8, Bolton; \$550. 5 acres of section 36, township 4. John Johnson (administrator of the

Ole Engberg estate) to John Enberg, south. range 4 east of the Williamette S. W. ¼ of the S. E. ¼ of section 22, meridian; \$10.

township 2 south, range 2 east of the H. H. Crosier et ux. to William R. Willamette meridian; and also a right Crosier, section 30, township 1 south, of way running north and south range 4 4east of Willamette meridian; through the middle of the north 1- of \$10. section 27 of said township; \$2400.

Portland Railway, Light & Power Akerson, Gooch & Co. to R. N. Jeusen, lots 4, 5, and 6, block 3, Willow pany, section 35, township 1 south, of range 1 east of Willamette meridian; H. Akerson et ux. to R. N Jensen,

2 and 3 block 3, Willow park: \$10. \$1.

Alian R. Joy to Judith M. Joy, S. 1/2 Real estate transfers filed with Reof N. W. 1/4 and S. W. 1/4 of the N. E. corder Dedman Wednesday are as foldelivered at the Court House not later 1/4 and los 2, in section 10, township lows:

5 south, range 4 east of the Willam-H. F. Freeze et ux. to John Alstad lots 14 and 15 and 16, of Walnut Grove Clyde P. Blazer et ux. to Sarah E. acres; \$1.

Blazer, *S acres, beginning near the James E. Hunt et ux. to Lewis E. corner of sections 9, 10 and 15 and 16, Smith, 15 acres of section 16, township of township 2 south, range 1 east of 4 south, range 1 east of the Willamthe Willamette meridian; \$1. ette meridian; \$1.

Nancy J. Hyde to Vonnie Wilkey, Joseph Albel et ux, to Emma Horlots 7 to 12, inc., block 72, Minthorns Real estate transfers filed with the county recorder Friday, were as fol-The Joseph Strowbridge Estate com-

lows: pany to J. C. Kirchum, 37.15 acres in Levi Hostetler et ux. to Enos Hosteter and Martha E. Kenagy, 75 acres in claim in township 2 south, range 3 The Paxton Tollet Co., Boston, Mass. section 32, township 4 south, range 1 east of the Willamette meridian; cast of the Willamette meridian; \$10. \$2919.20.

Name

dra.

L .L. Porter and Ora S. Porter to C. E. Sprague et ux, to G. W. Kes M. N. Stratton, E. 4 of tract 15, Pine selving, 100 acres in section 4 of town ley, of this city, have secured a marhurt: \$10.

S. E. Morrison to J. S. O. Wilson and lamette meridian; \$1. Gladys M. Purdy, 66.70 acres, begin ning at the N. E. corner of lot 2, of

county survey No. 1621/2 near the D. L. C. of Joseph C. Geer; \$1.

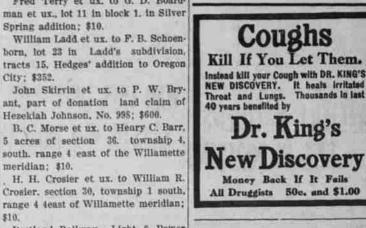
J. F. Johnson to Drusilla A. Sellers, trophy Thursday, again demonstrated 10 acres beginning at a meander corits winning streak today, winning its ner on the north side of the Tualatin river, and on a line between sections ries. The Barton nine was its oppon- 20 and 21, of township 2 south, range ent today and the score was 6 to 4 in 1 cast of the Willamette meridian and also 30 acres in section 20, township

W. C. Van Dersal et ux. to Bird B.

Clarke, W. ½ of S. E. ¼ of S. W. ¼ 5 section 22, township 2 south, range 2

\$1,000. A. V. Calkin (sheriff) to R. M. Phil-

acres in section 22, township 2 south, range 2 west of the Willamette me ridian; \$10.



company to Gratton Investment com- SPECIAL TO WOMEN

The most economical, cleansing and germicidal of all antiseptics is



A soluble Antiseptic Powder to be dissolved in water as needed.

As a medicinal antiseptic for douches in treating catarrh, inflammation or ucceration of nose, throat, and that caused by feminine ills it has no equal. For ten years the Lydia E. Pintsham ner et al. N. W. ¼ of S. W. ¼ of sec- Medicine Co. has recommended Paxtine tion 33, township 1 south, range 4 in their private correspondence with east of the Willamette meridian; \$1. women, which proves its superiority. Women who have been cured say it is "worth its weight in gold." At part of Robert Arthur donation land druggists. 50c. large box, or by mail.

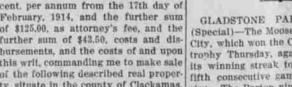
MARRIAGE LICENSE ISSUED. Gertrude M. Ware and Albert Morship 5 south, range 2 east of the Wil-lamette meridian; \$1.

STATEMENT of The Bank of Oregon City, of Gregon City, County of Clackamas, State of Oregon, showing the amount standing to the credit of every depositor July 1st, 1915, who has not made a deposit or who has not withdrawn any part of his deposit, principal or interest, for a period of more than seven (7) years immediately prior to said date, with the name, last known place of residence or post office address of such depositor, and the fact of his death, if known,

Doub	dence or Post	Dend, if faci	is known	
A 199 (1) (1) (1) (1) (1) (1) (1) (1) (1) (1)	active of a store	to Committee min	on the Charles Do Lanson A	and success in the
of Depositor Offi	ce Address	to secretary	OL CHREITEL 4	PERSONAL PROPERTY OF
BarnesOregon	City Operation	Not Kn	Williamenter	\$ 1.00
	Carlo Carlo Carlo	Brat Line	Contraction of the second s	6.90
RatesOregon	City, Oregon	**************************************	OWREES CONTRACTOR	
BlantonSpring	water, Oregon	Not Kn	OW B.	1.79
	Hatery Stephents	Dead		
Caril, Admr.				
s T. Forbes Oregon	City, Oregon	Not Kn	OWN	10,00
	City, Oregon	Not Kn	0.957.94	- \$0,00
	cuy, oregon	THE PARTY OF THE P		
E James Ex Oregon	City, Oregon	services Not Kn	WHERE FRANKERS	B2.95
L I. MorleyOregon	City, Oregon	Not Kn	1000	2.90
a te aloriey avantation	College and adding and	CONTRACTOR AND		1 1 1 1 1 1 1 1 1 1 1 1 1 1 1 1 1 1 1
McCarn Oregon	City, Oregon	verter-NOL BD	OW RULE AND STREET	19100
V. Rauch Oregon	City, Oregon	Not Kn	0.99711	5.00 3.94 1.87
	Contract of Contract of Contract	Stat Stat		1.07
Sprague Oregon	City, Oregoti			- ALC: 1
Walker		Defid	********	4.58
	City, Oregon	Mart West	Color To	1.75
A. Leis, Trustee Oregon	City, Oregon	Not Kn	OWIL	6.07
A. Leis, Trustee Oregon	City Ormeron	Not Kn	Olern	. 6,67
r runni rimron " Diekon	And all and all and an an	the state of the state		5.75
Murdock, Trusteb Oregon	City, Oregon	ALL NOL KD	WR	D. 10.
in this outstanding Provider of				

STAT Lips, 3 acress in the George Crow D. L. Ilps, 3 acress in the George Crow D. L. C. township 2 south, range 1 east of the Willamette meridian; \$529.70. John Engberg et uz. to J Haigh, 40 acress in section 22 forwaship 2 south. John Sager et uz. to J Haigh, 40 for move, and the amount to the credit of each deposite and address, fact of dea ment, showing the name. Last known residence or Post Office address, fact of dea ment, showing the name. Last known residence or Post Office address, fact of dea ment, showing the name. Last known residence or Post Office address, fact of dea ment, showing the name. Last known residence or Post Office address, fact of dea for move, and the amount to the credit of each deposite as required by the provise for Sections 7378-7381. Inclusive, Lord's Oregon Laws. E. C. cattrefield

Sections 7378-7381, inclusive, Lord's Oregon Laws. E. G. CAUFTELD. Subscribed and sworn to before me this 20th day of July, A.D., 1935. E. H. COOPER, Notary Public for Oregon. (My commission expires August 7th, 1915.)



lowing described tract: Part of the by virtue of a judgment order, de Ezra Fisher D. L. C. in T. 2 S. R. 2 E. Barton ... 0 0 0 1 0 0 3 0 0-4 8

February, 1914, and the further sum of \$125.00, as attorney's fee, and the further sum of \$43.50, costs and disbursements, and the costs of and upon this writ, commanding me to make sale of the following described real property, situate in the county of Clackamas,

Last Will and Testament of Eleanor

state of Oregon, to-wit: Thirty acres of land off the West end of the following described tract, the

east line of said thirty acres being

parallel to the west line of said fol- las for Barton. The acon

favor of the pennant winners.

R. H. E

Situate in the County of Clackamas of and under the seal of the above of the Willamette Meridian, described Moose012021000-7104 east of the Willamette meridian;