

virst publication, August 29, 1914. at Sheriff's Sale on Execution.

By virtue on an Execution of At-diment duly issued by the Clerk of Circuit Court of the County of Great Court of the County of Notice is hereby given that the hear. State of Oregon, dated the Northern Pacific Rai way Company. subay of August, 1914, in a certain stid day of August, 1914, in a certain stion in the Circuit Court for said stion in the Circuit Court for said state and County, wherein F. E. Fisk, Sate and County, wherein F. E. Fisk, State and County, wherein F. E. Fisk, plaintiff, recovered judgment sgainst s Plaintiff, recovered judgment sgainst s W. Tate, as Defendant, for the sum of Three Thousand Three Hundred Eighty-nine and 89-100 Dollars, with interest thereon at the rate of six per ent per annum from the 26th day of August, 1914; and for the further sum of Three Hundred Ninety-six and 20-100 August, 1914; and For the further sum of Three Hundred Ninety-six and 20-100 Three Hundred Ninety-six and 20-100 State and County, of May, 1914, filed in this office its amplication to select under the provisions of the act of Congress, approved July 1, 1898, (30 Stat. 597, 620) the SW4 SE4 Sec. 17, Twp. 25 S., R. 40 East, and the SE4 SE4 Sec. 23, Twp. 27 S., R. 41 East, W. M., more particularly de-scribed as follows, to-wit: Beginning at Post No. 1, 240 chains north and sec. Attorney's fee;

THEREFORE, NOTICE IS HERE-Waie, Malheur County, Oregon, sell thence west 20 chains to Post No. idders, for cash, the following deended real property, to-wit: The South Half of the Northwest

ortheast Quarter of the Northwest marter all in Section 24, Township 21 ath, Range 46 East of the Willamte Meridian in Malheur County, Ore-

Taken and levied on as the property the said above named defendant. S. Tate, or as much thereof as may necessary to satisfy the said judgent in favor of F. E. Fisk and August, 1914.

By Ross A. Soward,

Deputy. M. CRANDALL Attorney for Plaintiff, Vale, Oreg. at publication, September 26, 1914.

Notice for Publication.

Department of the Interior,

S. Land Office at Vale, Oregon, August 13th, 1914. NOTICE is hereby given that John son, to the disposal to applicant, should Sannon, of Mooreville, Oregon, who, m September 25th, 1911, made Add'l. Emestead application, No. 02000, for be E3 SE4, Sec. 26; and E4 NE4. Sec-BRUCE R. KESTER, BRUCE R. KESTER, an 35, Township 26 S., Range 37 E., intention to make three-year Proof, establish claim to the land above deed, before the Register and Re-er, U. S. Land Office, at Vale, ron, on the 16th day of September,

aimant names as witnesses: Turnbull, J. M. McEwen, Adolph er, of Mooreville, Oregon; Guy pson, of Ontario. Oregon BRUCE R. KESTER, Register.

15-Sept. 12.

Notice of Sale of Real Estate. the County Court of the State regon, for Malheur County. In the Matter of the

Notice For Publication.

(1520) Vale 20, Serial No. 03359 United States Land Office, Vale, Oregon, July 21, 1914.

Beginning at Post No. 1, 240 chains north and 20 chains west from Section corner on South side of Sections 32 and THEREFORE, That I will on the 29th 33, Township 25 South, Range 40 East, September, 1914, at the hour of of the Williamette Meridian; thence o'clock A. M. of said day, at the in entrance door of the Court House at the north 20 chains to Post No. 2, standing at the northeast corner of the tract;

the tract; thence south 20 chains to Post No. 4, standing at the southwest corner of the tract; thence east 20 parter and the South Half of the chains to Post No. 1, standing at the southeast corner of the tract and the place of beginning of the exterior

boundaries of the tract, which when surveyed will be the SW1 SE1 Sec. 17, Twp. 25 South, Range 49 East, W. M. 40 acres. Beginning at Post No. 1, 60 chains

to Sections 22, 23, 26 and 27, Twp. 27 South, Range 41 East, of the Willamgainst the said above named defen-to Post No. 2, standing at the northmements that have or may accrue. Dated at Vale, Oregon, this 28th day 20 chains to Post No. 3, standing at the northeast corner of the tract;

Summons

Oregon, for Malheur County, D. V. Shrader, Plaintiff, vs. Mollie

J. Shrader, Defendant.

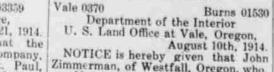
In the Circuit Court of the State of

acres.

Aug. 8-Sept. 12.

defendant.

D. H. KERFOOT, Sheriff, thence south 20 chains to Post No. 4, standing at the southeast corner of the tract; thence west 20 chains to Post No. 1, standing at the southwest corner of the tract and the place of begin-ning of the exterior boundaries of the tract selected, which when surveyed will be the SE1 SE1 Sec. 23, Twp. 27 South, Range 41 East, W. M., 40

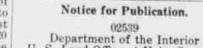


August 10th, 1914. NOTICE is hereby given that John Zimmerman, of Westfall, Oregon, who, on March 12th, 1909, made Desert-Land application, No. 0370, for the Ng NE4. Section 25, Township 18 S., Range 41 E., Willamette Meridian, has filed notice of intention to make final Proof, to establish claim to the land Proof, to establish claim to the land above described, before the Register and Receiver, U. S. Land Office, at Vale, Oregon, on the 14th day of Sep-

Notice for Publication.

tember, 1914. Claimant names as witnesses: Walter Broderick, J. D. Fahy, Lem Estes, Peter Zee, all of Westfall, Ore-

gon BRUCE R. KESTER, Aug. 15-Sept. 12.



U. S. Land Office at Vale, Oregon August 10th, 1914. NOTICE is hereby given that Leon-ard J. Huttula, of Ontario, Oregon, who, on January 24th, 1913, made Homestead application, No. 02539, for the Wi NWi. Section 32, Township 18

east from the Section corner common to Sectione 22 22 22 and the section to make Commutation Proof, to establish claim to the land above described, before the Register and Receiver, U. S. Land Ofce, at Vale, Oregon, on the 16th day September, 1914. Claimant names as witnesses:


Adolphus Payette, H. L. Brown, of Vale, Oregon; J. Taylor Yantis, Cy. Marshal, of Ontario, Oregon. BRUCE R. KESTER,

Aug. 15-Sept. 12.

Notice to Taxpayers.

Notice is hereby given, that the Board of Equalization of Malheur Any and all persons claiming ad-versely the lands described, or desiring County Oregon, will meet at the court house in Vale, on second Monday being the 14th day of September, 1914, for to object because of the Mineral character of the land, or for any other reathe purpose of Examining, and Equal-

izing the assessment Rolls, of Malheur County, for the year of 1914. LOUIS E. HILL, County Assessor

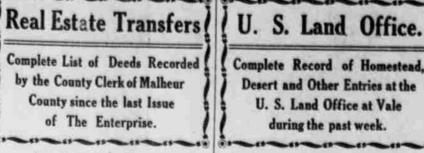


C. D. 225 Department of the Interior, U. S. Land Office at Vale. Oregon

August 27, 1914 To Patrick Smith of Burns, Oregon, Contestee: You are hereby notified that Ray E.

Agee who gives Crowley, Oregon, as his post-office address, did on June To Mollie J. Shrader, the above named IN THE NAME OF THE STATE 17th, 1914, file in this office his duly OF OREGON: You are hereby re- corroborated application to contest and

quired to be and appear and answer or secure the cancellation of your Homeduring to be and appear and answer or secure the cancellation of your Home-otherwise plead to the complaint filed against you in the above entitled suit on or before Monday, the 5th day of 2, and the N \pm NE \pm of Section 11, October, 1914, and if you fail to so ap-trouching 27 S., Range 39 E., Willampear and answer or plead for want thereof the plaintiff will take judg-contest he alleges that said Petrick



Aug. 24 to Aug. 29, 1914. A. R. Grant to William Smith, St NEINEI 30-15-47, April 8, 1914, \$1. Annie M. Weir et vir to Wm. R. Helm, metes and bounds in Jordan Val-

MALHEUR ENTERPRISE

ley, Aug. 24, 1914, \$1. Lulu Largey Catron to John W. Ca-

tron, Description too lengthy. July 14, 1914, \$10, United States to Frank McKnight,

lots 1-2 SEINEI, 1-23-42, April 17,

United States to James M. Boggess, NE1 32-16-47, June 6, 1910.

N1SW1 17-17-38, April 10, 1914.

1914.

Register.

Register.

Hall and Robert G. Young lot 16 Home Park Fruit Tract, May 1, 1914, \$495. T. S. Nisbet et ux to Hiram A. Vincent, lot 24 Home Park Fruit Tract, June 20, 1914, \$1250.

T. T. Nelsen

Funeral Director

UP-TO-DATE

Undertaking

Parlors

I Carry a Fine Line of

Undertaking Supplies

Hearse Service

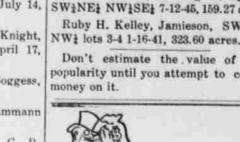
T. T. NELSEN

Licensed Embalmer

ARE YOU INTERESTED IN

VALE OIL LANDS?

The Future Looks Bright



Alfred H. Hampton, Huntington, Na SW1 SW1SW1 13, NE1NE1 14-14-43, 160 acres Carlton W. Pulliam, Hereford, Et

NW1 SW1NW1 NE1SW1 SE1 23 13-38, 320 acres.

Ruby H. Kelley, Jamieson, SW1 Sh

Don't estimate the value of your

United States to Bessie B. Cammann Arba F. Holbrook et ux to C. B.



of your buildings with Malthoid-

of them right and the cost will be

slight in comparison with the

ctory in the West where the

· are glad to recommend it.

ilthoid enthusiast.

endid results, you'll always be a

althoid roofing comes from a great

iginal ready roofing was made-it's

e most scientific roof yet made and

A Day with


Edison

What more delightful than to spend an entire day with this wonder-ful man who has given us the electric light, talking machine, motion pictures and "talking movies"? Mr. W. H. Meadowcroft, Edison's life long friend and personal secretary, presents such an opportunity fu

POPULAR ELECTRICITY

Chas. T. Miller, Huntington, SiNWi SW1NE1 NW1SE1 7-12-45, 159.27 acres.

popularity until you attempt to collect



and pay all your bills with checks, which is a more convenient way and at the same time establishes a credit.

Deposit Your Money

in the

In making loans a Bank will always take care of its customers first.

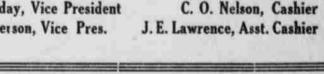
Give us your business and we will treat you right.

OFFICERS

SPECIAL FOR THE

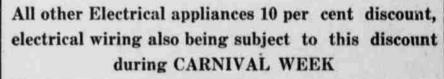
CARNIVAL

J. S. Edwards, President T. W. Halliday, Vice President W. R. Wilkerson, Vice Pres.



will sell an Electric Range We worth

\$80 for \$49



37

