CHANGE IN ROAD DISTRICTS

(Continued from yesterday.) That new Road District No. 17, Dauglas County, Oregon, shall be . Teacher of Band Instruments bounded and described as follows, + to-wit:

Road District No. 17. Beginning at the Northeast corner of Twp. 29 S., R. 3 W., South 6 street. miles, West 2 miles, South about % mile, to the Southeast corner of Sec. tion 3, Twp. 20 S., R. 3 W., West 3 miles, South 1 mile, West 2 miles. | Oakland, East on the North bound South about 14 mile to the Southeast dary line of the City of Oakland to corner of Sec. 12; Twp. 30 S., R. 4 the East line of Sec. 4 Twp. 25 S., W. Southwest corner of Sec. 11, Twp. quarter 30 S., R. 4 W., North 1/2 mile, West Twp. 3 mile, North 1/2 mile, West 3/4 East 21/2 miles, South 3/2 mile East mile, North 1 mile to the Northeast 11/2 mile, North 13/4 miles, East 1 corner of Sec. 4, Twp. 30 S. R. 4 mile, North 14 mile, East 4 miles, W., West 3 miles, South to the North 14 miles, fast 12 miles, South Umpqua River, down said North 41/2 miles to the place of bestream to its intersection with the ginning. West line of Twp. 20 S., R. 5 W., at

West 2 miles, North 2 miles, West bounded and described as follows. 4 miles, South 2 miles, West 5 to-wit: miles, South 1 mile, West 1 mile, South 3 miles, West 2 miles, South 6 miles, East 14 miles, North 1 mile, East 7 miles, North 2 miles, East 11 miles, North about 3 miles to the Northwest corner of Two, 31 S., R. 2 W., East about 245 miles to the Southeast corner of Sec. 33, Twp. 30 S., R. 2 W., North 5 mile, West & mile, North 1 mile, North 1 mile, North 1 East 55 mile, North on the section line about 11 miles to the North line of Two, 29 S., R. 2 W., West about 3 miles to the place of beginning, excepting the towns of Canyonville and Riddle.

It it further ordered that all of old Read Districts Nos. 17, 43 and 44 which are embraced in said new District No. 17, be, and same are, here-by abandoned and abollabed together with the office of road supervisor in each of said road districts thereof on and after the 6th day of October. 1915.

That new Road District No. 19, Douglas County, Oregon, shall be bounded and described as follows:

Road District No. 19.

Beginning at the Northeast corner of Sec. 13, Twp. 32 S., R. 4 W., West 6 miles, North 3 miles, West 6 miles, South 1 mile, West 24 miles, South to the South boundary of Douglas County, thence easteriy along said boundary to a point due south of the place of beginning, thence North to the place of beginning, excepting therefrom the City of Glandale.

It is further ordered that old road Districts Nos. 19 and 45 embraced within said new district No. 15, he, and same are, hereby abandoned and abolished together with the office of road supervisor in each of said road districts thereof on and after the 6th day of Otcober, 1915.

That new Road District No. 20; Douglas County, Oregon, shall be bounded and described as follows, to-wit:

Road District No. 20.

It is ordered that Road District No. 20 shall he and constitute the old Road District No. 20, except to etminate therefrom the incorporated City of Drain.

bounded and described as follows, wit: to-wit:

Road District No. 26,

· WRIGHT'S SCHOOL OF MUSIC · S. E. WRIGHT MRS. S. E. WRIGHT Teacher of Plano.

· Correct Instructions Given. •

. West about 114 miles to the R. 5 W., North % mile, to the West corner of Sec. 34, 24 8.. iR. -8 W.,

That new Road District No. 27. the Southwest corner of Sec. 7. Douglas County, Oregon, shall be

Road District No. 27.

Beginning at the East quarter cor ner of See. 25 T. 23 S., R. 1 W., W. about 619 miles to West quarter corner of Sec. 30 Twp, 23 S., R. 1 W., South 412 miles, West 12 miles, Bouth 112 miles, West 4 miles, South 14 miles West 1 mile, South 114 miles, West 115 miles, North 16 mile, West 214 miles, South to the Northcast corner of the City of Oakland, Westerly along the North' boundary of the City of Oakland to its intersention with Calapoola creek, down said stream to its intersection with

the North and South half section line Sec. 14 Twp. 25 S. R. 6 W., South about 1% miles to the South quarter corner of Sec. 23 Twp, 25 S., R. 6 W., East about % miles to the West line of D. L. C. No. 58 Twp. 25 S., R. 6 W., North along the West boundary of said Cl. No. 58 to the South line of Sec. 13, Twp. 25 S., R. 6 W., thence East about % milles to the Southeast corner of said Sec. 13. thence North 1/2 mile, thence East to the intersection with 110 boundary line of the City of Suther-

Hn, thence easterly and northerly along said boundary line to the Southwest corner of the SEM SEM of Sec. 9, Twp. 25 S., R. 5 W. North 1/4 mile, East 1/4 mile, South 14 mile, East 14 mile, North 15 mile, East 1/4 mile, South 3/4 mile, East mile North 1/4 mile, SEast 1/2 品 mile, North 12 mile, East to a point where the Northeast line of Lot 26 Block 3 Plat D of the S. L. & W. Co., extended intersects the South line of Sec. 1 Twp, 25 S., R. 5 W. thence Southeasterly to the most northerly corner of said Plat D, thence Southerly and Easterly along the North line of Plat B and Plat D of the S. L. & W. Co., to a point due South of the center of Sec. Two, 25 S., R. 4 W., North to the

center of said Sec. S. East 16 mile. North 116 miles, East 2 miles, North 1 mile, East 232 miles, North 32 mile, East about 18 miles to the East quarter corner of Sec. 25, Twp. 24 S., R. 1 W., North 6 miles to the place of beginning, excepting the City of Oakland,

Ity of Drain. That new Road District No. 26, Douglas County, Oregon, shall be Douglas County, Oregon, shall be bounded and described as follows, to-

Boad District No. 28.

Beginning at the Northeast cor-Beginning at the East quarter per of Twp. 26 S., R. 5 W., thence corner of Sec. 25, Twp. 23 S., R. 2 West 5 miles, North 3, mile, West ner of Twp. 26 S., R. 5 W., thence W., West 12 milles, South 1 14 mille, North 3, mille, West 1 mille, West 5 milles North 1 mile, West 1 South 1 mille, West 1 mille, West 2 b mile, North 32 mile, West 1 mile, South 2 miles, East 2% miles, South 36 mile, West 1 mile, South 1 South to the North Umpqua river, mile, West 2 miles, South 6 miles to Calapoola creek, down said stream with the South line of Sec. 11, Twp. to the North line of the City of 26 S., R. 5 W., East to the Southcast corner of Sec. 12. Twn 26 S.

RICHEST BABY EXPECTS NEW PLAYMATE —AND STORK WILL BRING IT TO HIM.



BABY VINSON MCLEAN, "RICHEST BABY IN THE WORLD," IS FINALLY TO HAVE A NEW PLAYMATE. HIS PARENTS HAVE SEARCHED THE WORLD OVER FOR A PLAYMATE TO AMUSE HIM AND NOW THE STORK IS TO BRING ONE AT CHRISTMAS TIME THAT'S SURE TO PLEASE THE BABY THAT HAS HAD EVERY SORT OF TOY IN THE WORLD TO PLAY WITH

.....

NOTICE TO SCHOLARS AND

TEACHERS.

> To every scholar in Douglas .

SPECIAL ATTRACTION.

As a special fair- week inducement the Majestic today offers a 7 reel show with a special three-part feature. The Terrible One, also three comedies, featuring Chas. Chaplin I athe Star Border, a Geo. Ads comedy and a Vitagraph comedy with Flora Finch. The manager says that he has always been in sympathy made this an all-laugh show as near as possible.

CALL FOR SCHOOL WARRANTS.

Notice is hereby given that all chool warrants of district No. 4. Douglas county, Oregon, to and including No. 411, endorsed March 5th, 1915, not paid for want of funds. and prior there to, are this day called for payment by the under-signed, and all interest thereon will


THE ORIGINAL

MALTED MILK

The Food-Drink for all Ages

Rich milk, malted grain, in powder form. For infants, invalids and growing children. Pure nutrition, upbuilding the whole body.


Invigorates nursing mothers and the aged. More healthful than tea or coffee.



FREE DEVELOPING FREE

Your films if bought of us. East man or Ansco Filnis and Packs, un til further notice CLARK & CLARK,

Unless you say "HORLICK'S" you may get a substitute. 953tf





Better Corn Flakes

made by a brand new process-mighty tasty and always ready to serve.

New Post Toasties

resulting from years of practice and study, are the inner sweet meats of choicest Indian Corn skilfully toasted to a crackly, golden-brown crispness

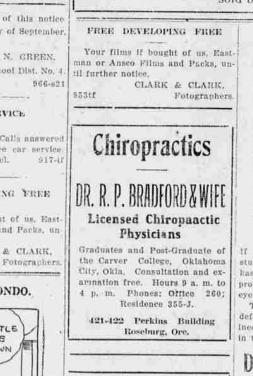
By a new process the true corn flavour, unknown to corn flakes of the past, is brought out in every flake.

As you pour Toasties from the package, note the little pearly "pufls" on the flakes-a distinguishing characteristic of these New Toasties, Another point-they don't mush down when milkor cream is added.

Insist upon these distinctive corn flakes-the New Post Toasties.

They're New and Different and Mighty Good!

-sold by Grocers everywhere.



Headquarters for




Children's Eyes

If your child is backward in his studies-does not like to study, or has symptoms of headnehe, you will probably find that there is some little eye trouble.

There may be no outward sign of a defect, yet the eyes should be exam-ined to make sure there is no fault in thom.

Dr. B. H. Whitmer OPTOMETRIST Eyrsight Specialist. Perkins Bldg. Suite 311 Take Elevator. ROSEBURG, ORE.



R. 5 W., North 2 miles to the place of beginning It is further ordered that all of old Road Districts Nos. 28 and 29

mbraced within the new district No. 28, be, and same are, hereby abanound and abolished together with the office of read supervisor in each of said road districts thereof on and after the 6th day of October, 1915. That new Hoad District No. 29, Donulas County, Oregon, shall ye bounded as follows, to-wit:

Read District No. 29. Town of Riddle, Douglas County Oregon, as incorporated.

(Concluded tomorrow.)


FREE DEVELOPING FREE

Your films if hought of us, Eastnan or Ansco Films and Packs, until further notice

CLARK & CLARK, Fotographers

Brassian Distant States Press

SOLD BY DRUGGISTS EVERTWHERE



Corn meal, of course! THERE MAY BE **GREATER HARDSHIPS** Than to Be Obliged to Go Without GOOD WHOLESOME MEAT FOR EVEN ONE MEAL. BUT WE CAN'T THINK OF ANY JUST OFF HAND. DON'T DO IT: IT ISN'T NECESSARY! WE SELL THE DEST OF MEAT! THE ECONOMY MARKET Phone 58 GEO, ROHLIAGEN, P.